FORM B - BUILDING

Massachuletts Historical Commission 80 Boylston Street Boston, Massachusetts 02116

Assessor's number	USGS Quad	Area(s)	Form Number
BK 4953 P6 293	LOWELL		
		L	
	Town Lowell		

Photograph

(3"x 3" or 3"x 5", only black and white) Staple onto the left side of the form. Indicate the address of the property on the back of the photo. Indicate the roll and film number of the negative here on the form.

roll film number

*	
10. 10. 10. 10	

Sketch Map

Draw a map of the area indicating properties within it. Number each property for which individual inventory forms have been completed. Label streets including route numbers, if any. Attach a separate sheet if space is not sufficient here. Indicate North. Address 20 Short Street

Historic Name unknown

Uses: Present ______ residence

Original residence

Date of Construction 1906 (date water connected)

Place (neighborhood or village) _____ Lower Highlands

Source City of Lowell - water department

Style/Form Modest Victorian Workers Cottage

Architect/Builder unknown

Exterior Material:

Foundation ______ concrete/block

Wall/Trim _____ asphalt_shingles - wood trim

Roof ______asphalt shingles

Outbuildings/Secondary Structures

garage of tar paper walls and roof

Major Alterations (with dates) none apparent

Condition fair

Moved 🖾 no 🗆 yes Date _____

Acreage 0.13 acres (5738 sf)

Setting ______residential bordering on commercial

Recorded by _____ Christine Albright

Organization _____ DRA Architects

Date (month/day/year) May 16, 1991

Follow Massachusetts Historical Commission Survey Manual instructions for completing this form.

BUILDING FORM

ARCHITECTURAL DESCRIPTION. see continuation sheet

Describe architectural features. Evaluate the characteristics of this building in terms of other buildings within the community.


This two story, single family residence has a large gabled roof over the main section. There is a single story, flat roof section in the rear. The front entrance is asymmetrical with a porch on one side and a bay window on the otherside. The house is now clad with asphalt shingles. The trim is wood with two detailed wood eave brackets remaining. The original post at the front entrance has been replaced with a metal support. The house is similar in size and style to many neighboring homes.


HISTORICAL NARRATIVE Discuss the history of the building. Explain its associations with local (or state) history. Include uses of the building, and the role(s) the owners/occupants played within the community.

There are no known historical references to this particular house. However, its style and size are representative of a modest, turn of the century workers house. It was typical of the homes built in the Lower Highlands neighborhood in the early 1900's, often on speculation. The Highlands neighborhood was one of several areas in Lowell which experienced considerable development in the early 1900's. The neighborhood offered workers the opportunity to live in a quiet, less congested area, apart from the Lowell Mills.

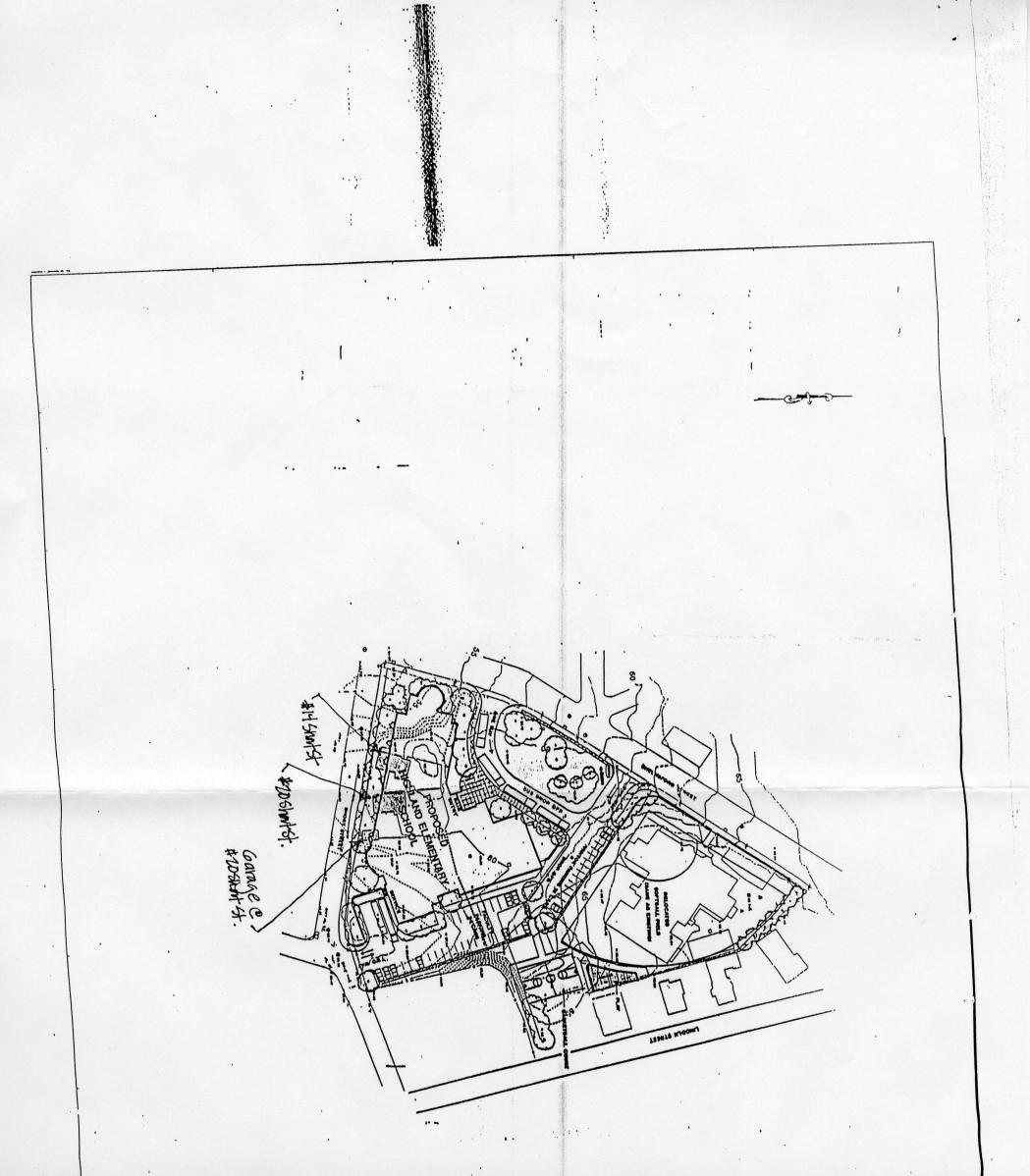
Lowell Historic Board - Kathleen Brooker <u>The Lowell Neighborhoods</u>, An Historical and Architectural Overview by Elizabeth Durfee Hengen, August, 1981

C Recommended for listing in the National Register of Historic Places. If checked, you must attach a completed National Register Criteria Statement form. No





....



Buchert . • ATT. "F" . • • • • • JOHN C CROWE ASSOCIATES Landscape Architects 385 Cancord Arenue 385 Cancord Arenue Schmort, Massachusetts (22178 ۱۱۲ <u>۱</u> Highlands Elementary School Lowell Massachusetts ·R· SITE PLAN 10 50 700 100 10 50 700 100 P •. • : .