OFFICE AT HAMILTON HALL



POST OFFICE BOX 865 SALEM, MASSACHUSETTS 01970 / PHONE (617) 745-0799

22 ANDREW STREET Built by, LOAMMI COBURN, master mason Circa 1808

Research by, Joyce King August 1988

"to preserve Historic Sites, Buildings and objects, and to work for the education of the community in the true value of the same." 22 ANDREW STREET

BOOK 9540 PAGE 539

DATE -

May 31, 1988

CONSIDERATION \$215,000

GRANTOR (seller) -

Mary Ann Tyburski and Paul B. Mullen


Land and buildings

GRANTEE (buyer) Daniel H. and J. Tracy Pierce ----

DESCRIPTION

PREVIOUS REFERENCE -

Being the same premises conveyed by deed of Mary Ann Tyburski widow of John R. who died in Salem, June 14, 1959, as recorded in book 6228 page 647.



BOOK 6228 PAGE 647

DATE -

March 11, 1976 CONSIDERATION -Nominal GRANTOR (seller) -Mary Ann Tyburski GRANTEE (buyer) -Mary Ann Tyburski, Patrick F. Mullen and Paul B. Mullen DESCRIPTION Land and buildings PREVIOUS REFERENCE -Being the same premises conveyed by deed of John N. Barbas and Katina P. Barbas on April 15, 1955 and recorded in book 4157 page 480.

BOOK 4157 PAGE 480

GRANTOR (seller) -

DATE -

April 15, 1955

None listed CONSIDERATION -

> John N. and Katina P. Barbas of Houston, Texas

> > Land and buildings

book 3856 page 50.

GRANTEE (buyer) John R. and Mary Ann Tyburski ----

DESCRIPTION ----

PREVIOUS REFERENCE -

Being the same premises conveyed by deed of Vincent P. Bane et ux on October 31, 1951, as recorded in BOOK 3856 PAGE 50

October 31, 1951 DATE -CONSIDERATION -None listed GRANTOR (seller) -Vincent P. and Mary E. Bane GRANTEE (buyer) -John N. and Katina P. Barbas DESCRIPTION Land and buildings PREVIOUS REFERENCE -For title see deed as recorded in book 3617 page 98. (Note: this reference is incorrect. Should be book 3617 page 598.)

BOOK 3617 PAGE 598 DATE -August 13, 1948 CONSIDERATION -None listed (mortgage \$8,500) GRANTOR (seller) -Catherine Daley GRANTEE (buyer) -Vincent P. and Mary E. Bane DESCRIPTION Land and buildings PREVIOUS REFERENCE -For title see deed of Mary J. McGinnes, July 29, 1938, recorded in book 3152 page 442.

BOOK 3152 PAGE 442

1

DATE -	July 29, 1938
CONSIDERATION -	None listed
GRANTOR (seller) -	Mary J. McGinnes
GRANTEE (buyer) -	Catherine I. Daley
DESCRIPTION -	Land and buildings
PREVIOUS REFERENCE -	See deed of Helen E. Sargent to Catherine I. Daley and me on Jan. 27, 1914, recorded in book 2246 age 384.

BOOK 2246 PAGE 384	
DATE -	January 27, 1914
CONSIDERATION -	None listed
GRANTOR (seller) -	Helen E. Sargent, widow
GRANTEE (buyer) -	Catherine I. Daley, wife of Eneas, in her own right and Mary J. McGinnes
DESCRIPTION -	Land and buildings
PREVIOUS REFERENCE -	Meaning and intending to convey the same premises to me by the heirs of Elijah Fuller as recorded in book 1587 page 222.

BOOK 1587 PAGE 222

DATE -

July 17, 1899

CONSIDERATION - \$1 and other valuable consideration

GRANTOR -Charles H. Fuller of Menlo Park, CA; Henry F. Balch and Sarah his wife in her own right, of Knights Ferry, Ca; G. Webster Peck and his wife Augusta in her own right, of Flushing, N.Y.; Henry A. Fuller and Ella C. Fuller of Tom's River, N.Y.; and William P. Fuller of Groveland, MA.

GRANTEE - Helen E. Sargent wife of George

DESCRIPTION - Land and buildings

PREVIOUS REFERENCE - Being the premises conveyed to Elijah Fuller on March 14, 1810 as recorded in book 188 page 217.

BOOK 188 PAGE 217 DATE - March 14, 1810 CONSIDERATION - \$1,190 (mortgage \$400) GRANTOR (seller) - Loammi and Polly Coburn GRANTEE (buyer) - Elijah Fuller, gentleman DESCRIPTION - Piece of land with the dwelling house PREVIOUS REFERENCE - None given BOOK 174 PAGE 221

DATE - November 22, 1804 CONSIDERATION - \$320 GRANTOR (seller) - Benjamin and Elizabeth Browne GRANTEE (buyer) - Loammi Coburn DESCRIPTION - Lot of land containing about 16 poles

Reference to book and page are deed books at the Registry of Deeds. Probate numbers are cases at Probate Court. All maps in this report are for illustrative purposes and are not meant to be exact. NOTES:

22 ANDREW STREET PERIOD: FEDERAL "A pair of elongated columns support the roof of the portico of this two-story, brick house (Flemish bond) with a brick cornice and typical Federal front entrance with fanlight. According to B. F. Browne's recollections, it was built by Loammi Coburn." (Salem Historic District Study Committee Investigation)

The first mention of a dwelling house on this lot appears in a mortgage, taken by Loammi Coburn from James Browne, on February 6, 1808 (book 183 page 144).

Salem tax records: Coburn Loammi 1807 - not listed 1808 - living in ward 4, taxed for a house valued at \$800 1809 - same 1810 - still listed under the ward 4 tax rolls, but is taxed for a house in ward 2 valued at \$800. (He sold the house during this year.)

Loammi Coburn, the son of Ezra and Phebe (Winn) Coburn, was born in Dracut, Mass. on November 14 1777. He married Mary Marshall, in Dracut, on February 5, 1805. She was born in Westford, Mass. on April 1, 1785 and died in Salem on March 17, 1836. Their children were:

George b. 1805 Loammi S. b. 1807; d. 1807 Loammi S. b. 1808; d. 1884 Simon M. b. 1811 in Dracut Mary Ann b. 1813; d. 1813 Augustus b. 1815 in Salem Mary J. b. 1825 Esther L. b. 1831

He married second, Joanna Butterfield on August 11, 1852. Loammi Coburn was also employed in the construction of 3 Broad Street (The Oliver School), 17 Chestnut Street, Saint Peter's Church and undoubtedly many other brick structures in Salem. Mr. Coburn died in Haverhill, from liver disease, on Dec. 3, 1850. His remains were brought to Salem and buried in the Howard Street Cemetery. As shown in the chain of title, the house was sold to Elijah Fuller in 1810. Some insight as to the Fuller family can be found in the 1850 Federal Census: Elijah Fuller age 73, tin plate worker, born Mass. n 52, born Mass. Harriet " Mary Ann " Ħ 37, born Mass. 11 Ħ 35, born Mass. Lucy n Henrietta " 33, born Mass. Edward A. " H 25, tin plate worker, born Mass. 11 " 19, born Mass. Sarah n Charles H. " 17, cabinetmaker, born Mass.

This house was called #20 Andrew Street until the mid 1860's when it was given its present number.

Elijah Fuller, tinplate worker, made a will on March 16, 1852 (probate 39838). The lower half of the dwelling house and land on Andrew street was bequeathed to his wife Harriet, for and during her natural life. After her decease the same was to go to "her two children Sarah and Charles" for their natural lives. The upper half of the dwelling house was bequeathed to Elijah's three eldest daughters Mary Ann, Lucy and Henrietta, for and during their natural lives. His shop and contents were bequeathed to his son William P. Fuller. Edward was left shares in the California Railroad. (Inventory enclosed) bought after his death, which happened in March, 1803, when he was aged 45, by Wm. Stickney, who removed it in parts to Bridge street. Mr. Briggs had a private cemetery, bordering on the court, in which several of his family were interred, and he had likewise a nursery for young poplar trees. There were several of these nurseries in the town, the poplar having been about that time introduced, and being a very graceful tree of rapid growth. was a great favorite, but its decay proved as rapid as its growth; it soon lost its heauty, and most of them were cut down and the nurseries abandoned. North of Mr. Brigg's house, stood the bakehouse of Benjamin Brown. I remember the bakehouse but not the man. He could not have been long gone, for he advertised ship bread and crackers for sale at his bakehouse near the Common, in 1791. I do not know anything more of him. Mr. Briggs left an only child, Anna, who married Jabez Baldwin, who erected the present Baldwin house. Baldwin was not a native of Salem, but came here a young man, and established himself as a jeweller, and kept his shop on part of the land where now is West place. He was an enterprising man, and kept a much larger stock of goods than any other person in the same line in town, and manufactured a large quantity of silver spoons and other articles of silver. He had a number of apprentices who boarded in his family, and as they passed two or three times a day over the Common, the path leading from the first opening in Newbury street, by the town pump, opposite the Franklin Building, to his house, was the best trodden on the Common. Two of his early apprentices are still living, viz.: George Baker, at Providence, R. I., and Stephens Baker, at Beverly, and also one who came a few years later, James Gould, at Baltimore. Mr. Baldwin built the brick house a little north of Mr. Brigg's house, subsequent to 1806, in which he afterwards lived, and in which he died, and which his widow and daughter now occupy. While carrying on business in Salem, Baldwin established in Boston, the house of Baldwin & Jones, of which Shreve, Stanwood & Co., are the successors. Baldwin's store in Salem, was entered by thieves the night of October 25, 1805, and jewelry worth \$3000 and over, stolen. This

Ľ,

was a very large robbery for Salem, and, as I remember, caused much excitement. The robbers were never discovered, but some months after, about seventy of his watches, and a considerable part of his jewelry were found secreted in the garret of the small pox hospital in great pasture; and on the 19th of April, following, four boys discovered in a hollow tree in North Salem, into which they had chased a squirrel, the remainder of the watches. Mr. Baldwin died Nov. 8th, 1819.

I come now to Andrew street, of which I gave an account not long since in your paper and will now recapitulate. The land through which the street is laid out, was early the property of Capt. Joseph Gardner, son of Thos. G. the first settler. Capt. G. who is spoken of by the early chroniclers as the brave Capt. Gardner, commanded one of the Salem companies in the Narragansett fight, 1675. See Felt's Annals, 1st edition, page 251. In this fight he was slain. His wife was Anna, daughter of Emanuel Downing and brother to the famous Sir George D. She afterwards became the second wife of Governor Bradstreet, and as his widow sold it to Joseph Andrew, in February, 1710-11. In the deed it is described as a piece of land and low mowing land containing 3 3-4 acres, bounded south with land of Christopher Babbidge, east with a lane or highway though now within the fence running from Hodges' cove to another cove nigh-Col. Higginson's pasture, north by land of Deliverance Parkman, and west by the Common or training field, being land which Capt. Joseph Gardner purchased of Wm. Browne, Esq. and Mr. Russell, and by his last will conveyed to me. John Gardner as administrator of Jonathan Andrew advertised this land for sale in 1788, as containing 4.1-2 acres, and the survey made by Gen. Gideon Foster in 1802, confirmed this last measurement. Joseph Andrew left this by will to his son Nathaniel A., and he bequeathed it to his son Jonathan A., who here carried on the tanning business, till his death, in 1781. The property was afterwards purchased by William 2 Browne and sons, who carried on tanning here, until 1802, when Andrew street was opened, and the land divided into lots for sale. The tannery was where the

293

294 YOUTHFUL RECOLLECTIONS OF SALEM,

house of Charles H. Miller, Esq. now stands, extending a little east over part of what is now the street. Houses were soon begun to be erected in the street. The first one I remember, was built by John Clark, a carpenter: Perley Putnam built the one lately owned by his family ; Capt. Samuel Masury, that which until lately was owned by his children. This was a plastered house at first, and the first one I remember to have seen. There were afterward many built in this way, but the plastering did not stand well, and it was taken off and the house clapboarded. The late William Ropes built the house his widow now occupies, quite early. Lemuel Payson, who was a hatter, and had his factory in the rear of the building next west of the Bowker Building, built the three-story house on the south side. Samuel Henderson, shipwright, owned the house in which his family a long time dwelt. Loammi Coburn built the brick house, which was afterwards Elijah Fuller's. Mr. Goss, grandfather of Francis P. G., owned the next one cast; a widow Patterson, one east of that, which is not there. The last one on that side was removed from Central street to make room for the Central Building, erected by W. S. Gray and Benj. H. Hathorne, in 1805. This was a house belonging to and occupied by Joseph Young, hatter, and organist of St. Peter's church, who died April 21, 1803, aged 46. On the north side, were two or three small houses that are not there now. The house on the western corner of Andrew street, where it intersects with Milk, was Horton's seed house, which was removed there and made into a dwelling house. Dr. Benjamin Kittredge owned and occupied it till his death. John Pellett, from Connecticut, had a school in one of the rooms in 1807. Next west stood a one-story house, owned and occupied by George Underwood, whose wife was a Wood, of North Salem. She kept a small shop in the house, which was liberally patronized by Master Pellett's scholars and the neighbors. The house lately Caleb Webster's, now owned by F. C. Butman, was a storehouse in Curtis street, removed to Andrew street in 1802 or 3, and fitted into a dwelling house, by two men, masons, who came from the neighborhood of Albany, and did not remain here long. They were Samuel and Timothy Tibbetts.

Capt. Benjamin Babbidge bought this house of the Tibbetts, and occupied it some years. He sailed from Salem, in command of a vessel, in 1811, and was never more heard from. His son, John B., married Sarah, daughter of Francis Pulsifer, a cabinet maker in Williams street, and died at City Point, Virginia, where he was in command of a vessel, August 2nd, 1826. This house had at first a flat roof, covered with tar, paper and gravel, but it did not keep out the water.

÷

۲

I have known the tide to come up frequently to Milk street and beyond. The laud has been filled up since. There was a spring of water a little east of the street, abounding in fine water, and it was often overflowed by the tide water, and after that had subsided, the spring water was fresh and palatable. To the east of that I have picked blackberries, and at the bottom near the tide was a row of stunted juniper trees. The south side of Andrew street extended much farther to the east than it now does. The old stone wall which marked its eastern boundary was (I think) as far east as the branch of the Eastern railroad now is, or beyond. It then formed a cove, called in Mrs. Bradstreet's deed, "another cove," but which I always heard called Shallop cove, and was told it was so called because the people in the earlier times laid their shallops up there to winter. The house on Pleasant street, now James Trefren's, was begun in 1799 and finished in 1800. It was erected by Wm. Brown and his son Benjamin, who occupied the western tenement. Joseph Vincent, jr., who had married Wm. Brown's daughter Hannah, in 1798, occupied the eastern one till his death. Pleasant street, from this point to Bridge street, had then recently been laid out, and there was but one small house north of this, occupied by a Reeves family, till we entered Bridge street; on the north side was an open field belonging to Col. Benjamin Pickman. Through this Pickman street was subsequently laid out, and afterwards Spring street. Pickman street was not at first open to Winter street, but soon was, and David Robbins built the brick house recently owned and occupied by the family of Mr. Israel Ward. Mr. Robbins was a mason, and at one time commanded the Mechanic Light


295

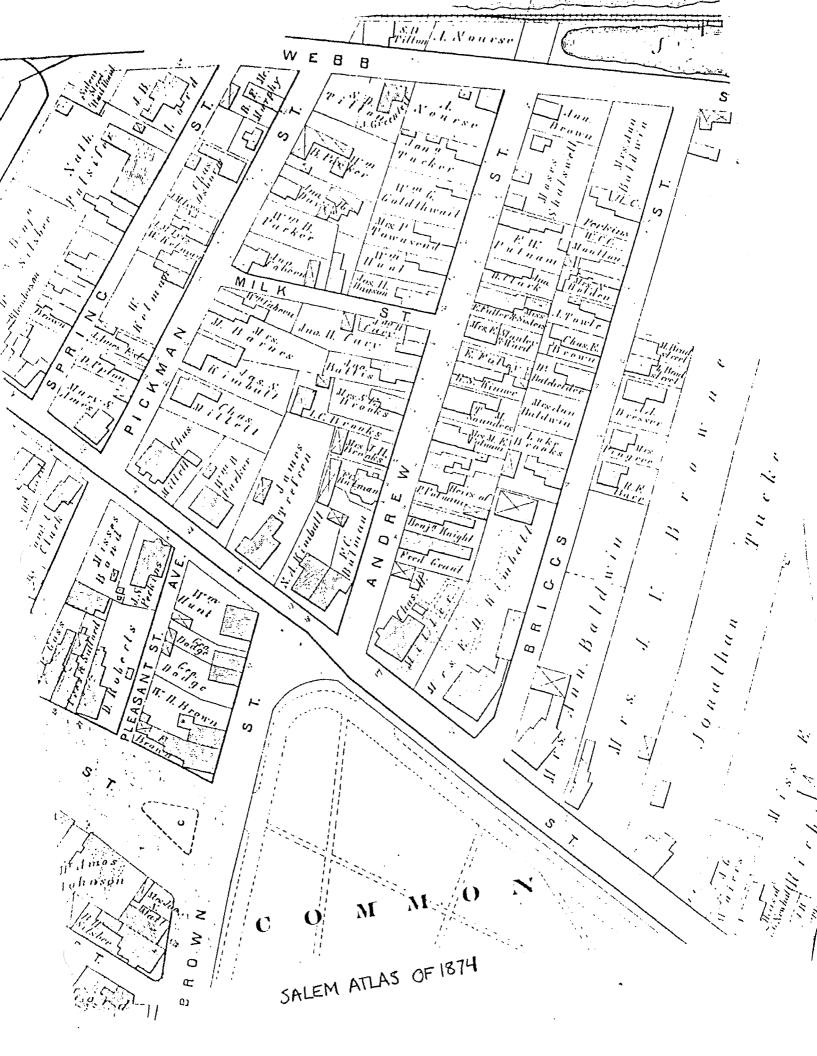
Elijah Auller late of Salem Deceased ESTATE OF Schedule B. PERSONAL ESTATE. 1 Side Board 8. 1. Card Jable 4 - - 12- 11 1 With Jable 3 & banc deals Chairs yser how q. 00 2 Cane Lean Rocking Chairs 5 24 4ds Carpen Anch 11.80 15-80 1 Air dight Stine "4 1 band table "1 5.00 1 Looking lylaps 2.50. 1 Secretary & Bout Case 5 ... Y. 50 Thouse Fable gui prote to the fable 4. 4 1 Clock . B3 & Glagg Chains 25ch \$2 ... 5. 00 In Common Chains 15 lis 2 Cheching Chairs . 50/15 . 1. 251 3 High back Rocking Chains 2.25, 24 yds barpetug 195. 9. 111 1 Sular Daup 157 1 1 hor Glads Lamps ... 50 2. 10 1 Air Fight Store 4.00 1 Bead & tead ... 45 ct. 4. 45 i Fronther Bou h. In I Looking Gals .. 25. 1 Dining Fable & Linh Som Marce B3 ... 4.11 Lat Fin Ware 3. Lat Wood in Ware SI 1 Mindlass Weadstead y. Heather Cied 8 15. 111 Bedding for 2 Beds \$1 Casy Chair 3 9. 00 Mahagany Cirles Fable 150 1 Dooking Glots B3 4.50 24 yes barpeting 2/. 7 9.00 1 Mahoganey Fuble 1,50 ... 111. 511 1 Wark Fable 50 Chy & Glay bott ener 6 hairs 1.50 .. 2. 00 1 Looking Glafs PI. 24 yas bar hetrig 11-2,50 5.50 1 Aureau 4 & i Readistand 9 Freuther Check hilly Beading 2 ··· 8. 117 1 Beadstead Ploo Freather Bea hily ... 7. 44 Bedding P2.111 1 Case Dowers Solo 2.50 Wash Stand & Fubs 1.00 Bota to And Somes 50 . Plated For Sett 5.00. 211-02 S Silver Spor 211 21511

1 Tular Darah 151 1 Ar glats da 1 Air Fight Store 4.00 1 (Bead & Tead ... 45 cli ... i Forther Bou hilly 1 Looking glass .. 25. · h.gz 1 Dining Fable & Link Som Marce B3 Lat File Mare 3 Lat Aroud in Mare " Buene Bar Mash Stand Bason & Gwer 2. Mindlass Weadstead y. Freather Cred Bedding for 2 Beds \$4 Casy Chair 3 9.00 Mahagany Einles Fable 150 1 Looking Glass B3 24 yes Carpeting 2/. 9 9.00 1 Mahoganey Fuble 1,50 ... 111. 511 1 Work Fable 50 Cby h Glay bott courd Chains 1.50 .. 1 Looking Glafs PI. 24 yes bar hetrig 1-4.50 5.50 Aurean 4 & i Readistead Freuther Ged hilly Beading · · · · 8. by 1 Beadstead "1.00 Freather Bea hily ... M. MM Bedding P2.111 1 Case Drawers . 5010 2.50 1 Lat Fin Mare 1.50 3 Filat Fronces Wash Stand & Jubs 1. an Bra for And Stones 50 Int Crochery & Glass Mare 8.50 Clothing 8 ... -.. 11. 50 \$215.11h 111 Shares in Naum heag Bank "95 9511.11 Contrin Hactury P95 190.00 V " Essece Rail Road "5 11 1. 2 ×100 Esseoc Rail Road Bonds .300 2 : Nate of William Poruller 91.33 dated Augith, 18485 115 . . 09 with Intresh to Freb 11" 18.53, -\$ 1681 " 15

Amount Brok over 1/181 ... /15 The Mare in Shok Large Wash Kettles \$2 ... 2 Watering Puts 1,50 - 5 Large oil Cannister 5 ~.... 8, 50 Mash Boilers Py. 51 . 1 Sun Mitahi # :- 211 Sin Paus 12 - 12. 50 -1 Gall Measures 2.50 - \$ 11 - 1/2 Gale Measures 1.50, 11 Dorumpets 1,50 ... 5 - 571 Bread Pours \$1.80 + 2 Weish Kettles 2 -10 Gall oil Canst 3 m 12.80 Gall Bails . 2.511 -5 Cullenders 2.25 ~ 5 Large Sea Kettles 5 - 9 - 75 · Sea Commisters 2 -14 Sea Cannisters 3.50 -11 " Summelles 1.98 - 7. 48. "it small Sunnells 2.30. 4 Dust Pans " - hamall Matering Patts D ~ 5. 30 Cusper Puts ... P1.50 + 8 Jea Puts 4 -5 pudding Boilers "1.50, ~ 7. 111 P. 1. forting States all Pails 1.25 with nil Posts . 1.20, ... 4. 12 11 Cand die to Measures 1.211 - 2) Water dippers his + que and any the grant and " 1.35 " hind measures Yn, 9 Maltalses butis 150, - 3.55 Quart. 1/2 pint measures 42 - The Gill bups 80 - 18 Round haves 1180 - 3, 12 Large Graters 1.25 -19 Small Graters 1.14 5 y Shaving Cups 1.14 - 3, 5/1 Late Scoope 25 - 3 Flower Broces . 31/2 - h pepper broces show n. 98 Gill Measures 24 . 15 Sin Dippers ... 411 . K. 5 Sin pans hopen 1. 3h Large Watering Ports \$1.50 - 41 nil Cam . 75 to 1 Chamber paie 1.25 3. 50 Large Scoopes . 2.25 - 2 Sunt Staves 1.15 -1 Smake fact 1.50 ~ 5.50 Spit Gooces ... 40 - 4 dron paus 1.50 - 12 Din plates 15 ... 2, 15 hat barens ... In - 2 Skimmens 33 - 2 - 1/2 Gale Measure 50 ~ 1.50 Gall Cannister 33 dil Matering Por 33 mil larmatter 15- 1.41 Viron Starks 511 - 3 Goal Shavels So . 4 1 Spours - 42 + 1.42 Fin handles ... 24 ~ 1 Molla Iser Pob ... 19 " & Copper Sink Subes " ... 1. 41 . Cheese Broc ... 15 - 3 Capper You Kettle butter 15 Inhoto two mane Danter Vesson 5 - 110 From Elbours _ PI, his 220 dimmele Receivers 2.50 - 2 Bap ho funnel 50 ~ 4. hos 1/4 the Sewter \$1.23 \$ 47 the Mire ... 3.76 -25 the Mire . P2 ... 1- 199 5 the Folder 2. 711 -138 1 11a Lead \$ 5.52 -18 " hand Leads \$ 1.118 ~ 9.31 9 " Ola Lead . Th, 244 " Configer 3.31 -1 pr Brats Audinous 50 ~ 4, 12 " Brats - 1.341 - 5h " Line - 4,48 - 511 ptaler & Sin 21.112/ -11. 48 In snee to XXV Sin 13, 22 - 47 Sheets 14 Squan tie 5, 872- 4 sheets D Sin 15 - 9. 84 11 " Light Sim "80 - 12 th " Prove 2.48 - 56 the Sheet Some 2.24 - 5.52 2 Hs Sheet Four 2.48 -108 the " " 4.32 - 2 Stiles Socto - 7.30 5 " Brak Knobs 12 - 1 Brafs bock 75 ct - 32 Jea hettle Noses 1.28 - 2. 15 18 Jea Kettle " 96 et - 44 pr - Caro 11 1 Lot Fin Rivets 84 ct -2.49 at fam al Call wind Brow the sterning ford Minn strangettoring and merer of 20 Large Rolling Machine 15- 1 Small folding Machine 3 -14 how der Caus - 5/10+ 18.56 on, of ald From \$3 - Grind Stone 25 c-2 Stave parts 50 c- 3 prota shears & ... h. 75 In on Stakes "15. 45-11 Sanall Stakes "1. 75-1 Dice"1. 511 - 8 ola Hammens 1.50 - 211 .. 50) pr bompases hzice -11 old stakes 500 Lob old files 40.50 - Jos Poldering from 2 - 3 - 12 oh old hundles 250 - Sold Stove & hije Store 2 to bulleb Moulds 2 - 3 Ladles 450 ~ 3 - 50 Wooden for mens SUC - Loh Small Fools 500 1 to Scales ve 25 c - Chairy Stove Suc -2.25 . P. barthous & - Charcoal & - nla Deskt Gase soc -1 Block Harmen B2 -. 50

·· 0/ 1/2 - - 11 91 0 11 Date Goope 25 : 3 delourer Divers Gill Measures 24 . + 5 Sin Dippers ... 411 . 4:5 Sin paus hizh ~ 1.3/ Large Watering Pots \$1.50 - 41 nil Cam 75 4 1 Gramber paie 1.25 3. 50 Large Scoopes . 2.25 2 Stant Staves 1.45 -1 Smake Jack 1.50 -5.50 Spit Consees ... 411 - 4 Grow paus 1.51 - 12 die plates 1/5 ... 2, 15 hat lavera ... Ily ~ 2 Skimmens 33 - 3 ./2 Gale dreasung 50 .. Gall Cannister 33 11 Matering 2006 33 - 2 Stranglow 15 - 1.41 Ston Startes 50 - 3 Goal Shavels 50 - 7 1 Spours Fin handles ... 24 ~ 1 Molla the Pob ... 19 'S Copper Sinte Subes #1 ... 1. 41 . Cheese Broc ... 15 - 3 Capper You Kettle buttown 45 Sals oto two mane Lautern Ve 350 m 5 - 111 From Elbours PI, 111 -211 Minunele Roceivers 2.50 - 2 Bap hs furnel 50 - 4. 111 " 1/4 the Peroter \$1.23 \$ 44 the mire 3:46 25 the mire P2 ... 1- 99 5 the Folder 2. 71 -138 " 11a Lead \$ 5.52 -18 " hand Leads \$ 1.118 - 9.31 Configuer \$3.36 - 1 pr Brats Andinus 50 ~ 4 , 12 Ald Lead - Th, 244 " 1 " Brats - 1.34 - 5/ " Line - 4,48 - 511 ptaler & Sin 24.112/ -11. 48 In snee to XXX Sin 13, 22 - 4Y once to 14 Squan tin 5, 812- In sheets D Sin 15 - 9. 84 " Light Sim " 80 - 12 Ho " Prove 2.48 - 56 Ho Sheet Some 2.24 - 5.52 Sheet Srow 2.48 - 108 Ho " " 41.32 2 files Socto - 7.30 0 2 Hs Sheet Srow 2.48 -1118 Hi " 5 " Brak Knobs 12 - 1 Brafs book 75 cts - 32 Jea Kettle Noses 1.28 - 2. 65 18 Jea Kettle " 96ets - 444 pr - Cure 11 " Lot Fin Revets 87 ct -2.49 at lan of Call discher fremming House Minn Steingettoren generaliner 25 Darge Rolling Machine 15 - I Small folding Machine 3 - 14 how der Caus . 5her 18.56 or, of ald From \$3 - Grind Stone 25 c-2 Stave parts 50c-3prota shears 3 h. 75 Anon Stakes \$15.75-1 Small Stakes "1.75-1 Dice 1.51 - 8 ola Hammers 1.50 - 20. 50 har Compases have to old statis soc Los old Stilles te so Los boldering Strong 2 m 3 - 112 oh old hundles 25c - Sold Store & hije suc 2 to bulleb Moulds 2 - 2 Ladles 45c ~ 3 - 50 Wooden for mers suc - Los small Fools too it Scales ve as c - Chair & Stove suc -2.25 "It ald hattens "I - Charcoal BI - ald Deskt Gase soc - Block Hammen B2 -4.50 It's Lead . 32 c 211 It's Store hipe \$2 - Stire board & drum SDC - -2 - 82 Ha Bailer & Entfee Roaster 50 c - 48 115 old Drow Weights - 4845 -11.98 511 - 81/2 the brafs Thettle 850 - Lat of bla Hammans 25 ~ 1. 60 1900-20 1 pr Scales





1.1 ノ U). FANNING PNINNE . مربع W.J.CO" OH Ĺ E. 8. GLOUTMAN G FA WEBB 100 Nida MCCRANE 01 5.0 6 / ("ro) 1 CLOUTNA 1 ų, A ARS. NA DEL E. 1. 4 L'HARY ROSE 1, 6 12 + IEBSCH 17 4 jš MAT PEGELL KG. W. e . H. G. 2 7.1 ERKINS LOVETT GRIGG EST. R READWELL V. S. E.G. HADGH NONNSON E.C. MOULTO TEVENSON hi. M. EST SMITH ¢ ANJ E.FOLEY ST AL 5 NEHATLL HOLDEN AL W. IA CLAPP CAMPBELL A EJELLY FULLER LP 722.25 V 14. 4. L.H. H.A.R.D W.A. CLAPP e)j CURTIS Miltester. A FOISON STANLEY ES CLAPD S MENIGNEY E.FOLDY 5 AULADD UAS. 15 АŽ r ---SKINNER DRESSER ET: :: ANNING v LAAREY V S E.R. CHON H.J. TUTTS TILDRICK S.R. PINGREE Ś MASTEVENS S ۴ 1 PODEL OVYOVAN GADSTIGHNEY **X** 31 NA THON E. A. tHR HART O. C. BROWN S. W. PEASE 18A. 4122 ઝ R BANIGHT EST. "G. 7 ¢qox MAS F.D. HIMBALL 5 同時 B.F.E.LL 4 H 2 A DAVENPORT **さ**う V GRANT EST. PORTER 4 EWES Ŀ YOUNG Ĩ K X WM. HART WAS 18. 4 SIMONDS 14.875 CLATP ARTSHORN To S (A) 5. 5. Q: HA GLAPP ۍ. ر. (A.BEZYKWAN) 討 COSSPEED STEVE Q A.C. G.A.NEAK Ń 4! - **- :** : : 1:A SHINGTON 4 MERRILL EST. M W.O. ARNOLD M. E. $[\mathfrak{A}]$ Lesi. JAS. 00A ISANNINGS lXj in the second ist son ARSH L. BOWDOIN BHOWH A. C. C. A CHSO 四 SQ. ĨĹ

1956 C . С A μ 5 (r) WEBB D Ì <u>вала (175</u>). Подат 7 6 7 A: D \mathbf{p} (2in n ر ع لا , **T**] 1.0 Э 1 2[" ב ע 7 R 0 *"* Į, [. A 21 02 ., D "1' 1) 1) Ľ E D () (22 2 д 1. 1 D n , <u>L.</u> CF 1 D D *,*, p I BOARDMAN . Ŧ 1117 (1. 2 ;; 3 6 7<u>7</u>7) 12 57 HILH 1. М Т D 5 Ì 0 1 4 BRIGGS J 1. D PICKMAN 7A D PF " pre Ha p' ANDREW (A »? ["] ۲ « ויין געריי 1. р Þ, P BROOKS ני 2 cr 0 PT 2 2 F., . D \$ 2 `ھ nii \$ 7 D ามเ σ Ā 0 71 JI D n p 0 J. PLEASANT D [4..... in \$. D ŝ. PLEASEEFA 1 54.45