

393 Essex Street

Built 1747

by Timothy Lindall

Salem politician and Speaker of the House of Deputies

Prepared by Dan Graham, PhD, November 2023

Date	Grantee	Grantor	Price	Book-Page
2021 Dec 21	Old Fezziwig LLC	393 Essex Street Realty, LLC	\$1,025,000	40619-560
2017 Mar 31	393 Essex Street Realty, LLC	James J. Jervinis, Trustee of Tuition Realty Trust	\$775,000	35778-201
1991 July 19	James J. Jervinis, Trustee of Tuition Realty Trust	Frederick P Keach Margaret A Keach	\$240,000	10876-364
1988 Apr 20	Frederick P Keach Margaret A Keach	Frederick P Keach	\$1	9604-399
1961 May 26	Frederick P Keach	Louis D Savage Raymond A Dillon Edward P Wells	"consideration"	4775-254
1959 June 29	Raymond A Dillon Edward P Wells Louis D Savage	L Alexander Vance	"consideration"	4576-224
1957 Jan 29	L Alexander Vance	Adelard Bouchard	"consideration"	4346-245
1944 Apr 22	Agnes G Bouchard Adelard Bouchard	William A Fay	"consideration"	3365-359
1923 Oct 4	William J Fay	Ethel B M Plant (formerly Perkins)	"consideration"	2575-74
1920 Oct 15	Ethel B M Perkins (wife of Frank S)	Edith H Andrews (widow)	"consideration"	2466-544
1891 July 28	William P Andrews	Samuel P Andrews	\$5725	1325-285
1889 July 30	Samuel P Andrews	John P Andrews (exec of John H Andrews)		1255-72
1862 Dec 3	John P Andrews	George Andrews (executor Barnabas Davis)		644-251
1855 May 5	George Andrews	John P Andrews	\$1800	513-66
1853 Aug 10	Samuel P Andrews	George and John P Andrews	\$1000	481-160
1853 Feb 28	George Andrews	John P Andrews (adm of Nancy Andrews)		473-284
1843 Apr 1	Nancy Andrews	John P Andrews	\$1	336-149
1832 Dec 4	John P Andrews	Stephen Fogg Lucinda Fogg	\$224	267-196
1815 May 26	John Hancock Andrews	Lois Barnard	\$6,050	205-29
1795 Dec 15	Thomas Barnard	Benjamin Carpenter Abigail Carpenter	\$2500	160-128
1795 Nov 30	Benjamin Carpenter	Francis Bayard Winthrop	\$2500	159-208
1786 Dec 19	Francis Bayard Winthrop	Thomas Lindall Winthrop	1800 pounds	146-182/183
1737 Jun 25	Tim Lindall	David Flint	225 pounds	73-122

Unofficial Property Record Card - Salem, MA

General Property Data

Parcel ID 25-0200-0

Prior Parcel ID --

Property Owner OLD FEZZIWIG LLC

Mailing Address 395 ESSEX STREET

City SALEM

Mailing State MA Zip 01970

ParcelZoning R2

Account Number

Property Location 393 ESSEX STREET

Property Use Apts. 4-8

Most Recent Sale Date 12/29/2021

Legal Reference 40619-560

Grantor 393 ESSEX STREET REALTY, LLC,

Sale Price 1,025,000 Land Area 0.207 acres

Current Property Assessment

Building Value 715,600 Card 1 Value

Xtra Features Value

Land Value 178,300

Total Value 893,900

Building Description

Building Style Apt 4-8

of Living Units 5

Year Built 1775

Building Grade Average (+)

Building Condition Avg-Good

Finished Area (SF) 5290

Number Rooms 17

of 3/4 Baths 3

Foundation Type Brick/Stone Frame Type Wood **Roof Structure Gambrel**

> Roof Cover Asphalt Shql Siding Clapboard

Interior Walls Drywall

of Bedrooms 6

of 1/2 Baths 1

Flooring Type Hardwood **Basement Floor Concrete**

Heating Type Forced H/Air

Heating Fuel Gas

Air Conditioning 35%

of Bsmt Garages 0

of Full Baths 3

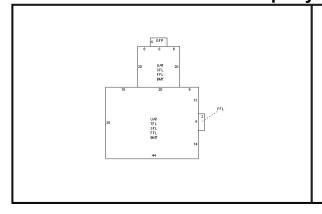
of Other Fixtures 2

Legal Description

Narrative Description of Property

This property contains 0.207 acres of land mainly classified as Apts. 4-8 with a(n) Apt 4-8 style building, built about 1775, having Clapboard exterior and Asphalt Shgl roof cover, with 5 unit(s), 17 room(s), 6 bedroom(s), 3 bath(s), 1 half bath(s).

Property Images





Disclaimer: This information is believed to be correct but is subject to change and is not warranteed.

Massachusetts Cultural Resource Information System Scanned Record Cover Page

Inventory No: SAL.714

Historic Name: Lindall - Barnard, Rev. Thomas

House

Common Name: Andrews, John H. House

Address: 393 Essex St

City/Town: Salem

Village/Neighborhood: Central Salem;

Local No: 25-200;
Year Constructed: C 1740
Architectural Style(s): Georgian;

Architect(s): McIntire, Samuel;

Use(s): Multiple Family Dwelling House; Professional Office; Single Family Dwelling House;

Significance: Architecture;
Area(s): SAL.HJ, SAL.HU

Designation(s): Nat'l Register District (08/28/1973); Local Historic District (03/03/1981);

Building Materials: Roof: Asphalt Shingle;

Wall: Aluminum Siding; Wood;

Foundation: Granite;

Demolished No



The Massachusetts Historical Commission (MHC) has converted this paper record to digital format as part of ongoing projects to scan records of the Inventory of Historic Assets of the Commonwealth and National Register of Historic Places nominations for Massachusetts. Efforts are ongoing and not all inventory or National Register records related to this resource may be available in digital format at this time.

The MACRIS database and scanned files are highly dynamic; new information is added daily and both database records and related scanned files may be updated as new information is incorporated into MHC files. Users should note that there may be a considerable lag time between the receipt of new or updated records by MHC and the appearance of related information in MACRIS. Users should also note that not all source materials for the MACRIS database are made available as scanned images. Users may consult the records, files and maps available in MHC's public research area at its offices at the State Archives Building, 220 Morrissey Boulevard, Boston, open M-F, 9-5.

Users of this digital material acknowledge that they have read and understood the MACRIS Information and Disclaimer (http://mhc-macris.net/macrisdisclaimer.htm)

Data available via the MACRIS web interface, and associated scanned files are for information purposes only. THE ACT OF CHECKING THIS DATABASE AND ASSOCIATED SCANNED FILES DOES NOT SUBSTITUTE FOR COMPLIANCE WITH APPLICABLE LOCAL, STATE OR FEDERAL LAWS AND REGULATIONS. IF YOU ARE REPRESENTING A DEVELOPER AND/OR A PROPOSED PROJECT THAT WILL REQUIRE A PERMIT, LICENSE OR FUNDING FROM ANY STATE OR FEDERAL AGENCY YOU MUST SUBMIT A PROJECT NOTIFICATION FORM TO MHC FOR MHC'S REVIEW AND COMMENT. You can obtain a copy of a PNF through the MHC web site (www.sec.state.ma.us/mhc) under the subject heading "MHC Forms."

Commonwealth of Massachusetts
Massachusetts Historical Commission
220 Morrissey Boulevard, Boston, Massachusetts 02125
www.sec.state.ma.us/mhc

This file was accessed on: Wednesday, August 9, 2023 at 3:26 PM

NRDIS 8/28/73; LHD 3/3/81



Kim Withers Brengle

Salem Planning Department

Recorded by

Organization

Date Recorded 1/96

Area(s) Form Number **USGS** Quad Assessors' Number 25-200 Salem HU 714

Town Salem

Place (neighborhood or village) Central Salem Address 393 Essex St.

Historic Name Lindall-Barnard-Andrews House

Uses: Present Office, Multi-family Original Single family dwelling

Date of Construction c. 1740

Style/Form Georgian

Architect/Builder

Exterior Material:

Foundation granite Wall aluminum siding Roof asphalt shingle

Outbuildings/Secondary Structures

Major Alterations (with dates)

siding

Condition fair

Moved x no yes Date

Acreage less than 1 acre

Setting Close to a busy street in a dense area of 18th &19th century residential buildings.

RECEIVED

JUL 0 8 1996

MASS HIST. COMM.



BUILDING FORM

393 Essex St., Salem

ARCHITECTURAL DESCRIPTION ____ see continuation sheet

Describe architectural features. Evaluate the characteristics of this building in terms of other buildings within the community.

393 Essex Street is one of several Georgian-style houses on Essex Street, but due to the addition of aluminum siding is less intact than many. Others nearby include 314, 318, and 365 Essex Street. Set back slightly from the street, it is a two-and-one-half-story house on a rectangular plan with a gable-roofed rear ell. The main block of the house is five bays wide by three bays deep; the ell extends two bays. It has a gambrel roof clad in asphalt shingles, pierced by three pedimented dormers, an interior end chimney (E), and an interior chimney at the rear. The low foundation is granite and the walls are clad in aluminum.

The center entry consists of a panelled door with a five-light transom set in a pedimented surround with fluted pilasters. A center entry on the west elevation is set in an enclosed gabled porch with a pediment, pilasters and sidelights; it appears to have been altered or added. Most windows have 6/6 sash, set in simple molded cases; second-story windows rise to the cornice. Windows at the ell have 9/6 sash, and third-story windows at the end elevations have 12/8 sash. Other features include flush eaves and slight cornice returns. In addition to the siding, alterations include an iron fire escape (SW), and wooden exterior stairs to the second story of the ell (S).

The present condition of the interior is unknown, but Cousins and Riley described the stairhall as typical of its type, with a baseboard, flat dado, and chairrail with wallpaper above. Several Federal style mantels are believed to have been added near the turn of the nineteenth century, including one attributed to Samuel McIntire by Fiske Kimball. HABS photographs (MASS-484, 1938) exist of the wooden fence with round pickets, fluted pilasters and urn. This fence does not survive.

A driveway extends along the east side, and the lot is paved at the west and rear.

HISTORICAL NARRATIVE ____ see continuation sheet
Discuss the history of the building. Explain its associations with local (or state) history. Include uses of the building and the role(s) the owners/occupants played within the community.

393 Essex Street is said by Thayer to have been built c. 1740 for Judge James Lindall, although Cousins and Riley say it was built in 1747 by Timothy Lindall, Salem politician and Speaker of the House of Deputies (1720-1721). The earlier date and owner seem to be more widely accepted.

It was later the home of Reverend Thomas Barnard (1748-1814). Barnard came from a family of clergy, and was the pastor of the North Church. He also was described as the peacemaker at Salem's Revolutionary War skirmish at the North Bridge. Barnard is reported to have kept a large garden behind the house. It was during Barnard's ownership that the Federal mantels were probably added.

The house was purchased in 1816 by John H. Andrews, and remained in the Andrews family throughout the nineteenth century. Ownership passed to his son, Captain John P. Andrews, while occupants included Reverend Samuel Andrews (1836), George Andrews, merchant (1850), and John P. Andrews (1870s and 1880s). The 1911 atlas lists the owner as William P. Andrews, and the house appears to have been rented then to W. W. Coolidge, a lawyer. By 1930 the house was being used as a multi-family residence. It currently houses a doctor's office and apartments.

BIBLIOGRAPHY and/or REFERENCES x see continuation sheet

Cousins, Frank and Riley, Philip M. <u>Colonial Architecture of Salem</u>. Boston: Little, Brown and Company, 1919. Hopkins, G. M. <u>Atlas of Salem, Massachusetts</u>. Philadelphia, 1874.

INVENTORY FORM CONTINUATION SHEET

Community

Property Address

Salem

393 Essex St.

Massachusetts Historical Commission Massachusetts Archives Building 220 Morrissey Boulevard Boston, MA 02125

Area(s) Form No.

HU 714

BIBLIOGRAPHY (Continued)

Massachusetts Historical Commission. <u>Historic American Buildings Survey: Massachusetts Catalog</u>. 1965, p. 53.

McIntyre, Henry C. E. Map of the City of Salem. Philadelphia, 1851.

Reardon, Elizabeth K. Salem Historic District Study Committee Investigation. Typescript, 1968.

Richards, L. J. Atlas of the City of Salem, Massachusetts.... 1897.

Salem City Directories, 1836-1970.

Thayer, Oliver. "Early Recollections of the Upper Portion of Essex Street." <u>Essex Institute</u> <u>Historical Collections</u>. July-September, 1884.

Tolles, Bryant F. Tolles, Jr. <u>Architecture in Salem</u>. Salem: Essex Institute, 1983, pp. 151-152. Walker Lithograph and Publishing Co. <u>Atlas of the City of Salem, Massachusetts</u>. Boston, MA, 1911.

Recommended for listing in the National Register of Historic Places. If checked, you must attach a completed National Register Criteria Statement form.

FORM B - STRUCTURE SURVEY	7200 Salzm USA 74 G
MASSACHUSETTS HISTORICAL COMMISSION Office of the Secretary, State House, Boston	Street 393 Essly St. Ha
	Name Linday - Barnard - Andrews
	Original Use NOW9 NRDS/2
	Present Use 15. Office
	Present Owner
	Date 1740s Style 12- Federal
	Source of Date SHDSC - See Tever
ty	Architect
ion	rated Moved Altered
le	None SITE endangered by
CR	IPTION
Lov	w Material:
WALL COVER: Wood	Brick Stone Other
STORIES: 1 2 3 4 CHIMNEYS: 1 2 3 4	Center End Cluster Elaborate Irregular
ATTACHMENTS: Wings Ell Shed Dependency	Simple/Complex
illimitation wings has been belonding	Dimpio, Compion
PORCHES: 1 2 3 4 Portico Balcony	Recessed
PORCHES: 1 2 3 4 Portico Balcony ROOF: Ridge Gambrel Flat Hip Mansard	Recessed
PORCHES: 1 2 3 4 Portico Balcony ROOF: Ridge Gambrel Flat Hip Mansard Tower Cupola Dormer windows Balu	Recessed
PORCHES: 1 2 3 4 Portico Balcony ROOF: Ridge Gambrel Flat Hip Mansard Tower Cupola Dormer windows Ball FACADE: Gable End: Front/Side Symmetric	Recessed astrade Grillwork cal/Asymmetrical Simple/Complex Ornament
PORCHES: 1 2 3 4 Portico Balcony ROOF: Ridge Gambrel Flat Hip Mansard Tower Cupola Dormer windows Ball FACADE: Gable End: Front/Side Symmetric Entrance: Front/Side Centered Double Feat	Recessed astrade Grillwork cal/Asymmetrical Simple/Complex Ornament ures: Prduntted
PORCHES: 1 2 3 4 Portico Balcony ROOF: Ridge Gambrel Flat Hip Mansard Tower Cupola Dormer windows Ball FACADE: Gable End: Front/Side Symmetric Entrance: Front/Side Centered Double Feat Windows: Spacing: Regular/Irregular Identical	Recessed Instrade Grillwork cal/Asymmetrical Simple/Complex Ornament ures: Praumuted
PORCHES: 1 2 3 4 Portico Balcony ROOF: Ridge Gambrel Flat Hip Mansard Tower Cupola Dormer windows Ball FACADE: Gable End: Front/Side Symmetric Entrance: Front/Side Centered Double Feat	Recessed astrade Grillwork cal/Asymmetrical Simple/Complex Ornament ures: Prduntted
PORCHES: 1 2 3 4 Portico Balcony ROOF: Ridge Gambrel Flat Hip Mansard Tower Cupola Dormer windows Ball FACADE: Gable End: Front/Side Symmetric Entrance: Front/Side Centered Double Feat Windows: Spacing: Regular/Irregular Identical	Recessed astrade Grillwork cal/Asymmetrical Simple/Complex Ornament ures: Prduntted
PORCHES: 1 2 3 4 Portico Balcony ROOF: Ridge Gambrel Flat Hip Mansard Tower Cupola Dormer windows Ball FACADE: Gable End: Front/Side Symmetric Entrance: Front/Side Centered Double Feat Windows: Spacing: Regular/Irregular Identical Corners: Plain Pilasters Quoins Obscured	Recessed Instrade Grillwork cal/Asymmetrical Simple/Complex Ornament ures: prdunguted al/Varied
PORCHES: 1 2 3 4 Portico Balcony ROOF: Ridge Gambrel Flat Hip Mansard Tower Cupola Dormer windows Balu FACADE: Gable End: Front/Side Symmetric Entrance: Front/Side Centered Double Feat Windows: Spacing: Regular/Irregular Identical Corners: Plain Pilasters Quoins Obscured OUTBUILDINGS	Recessed Instrade Grillwork cal/Asymmetrical Simple/Complex Ornament ures: prduntited al/Varied LANDSCAPING 6. Footage of structure from street
PORCHES: 1 2 3 4 Portico Balcony ROOF: Ridge Gambrel Flat Hip Mansard Tower Cupola Dormer windows Balu FACADE: Gable End: Front/Side Symmetric Entrance: Front/Side Centered Double Feat Windows: Spacing: Regular/Irregular Identical Corners: Plain Pilasters Quoins Obscured OUTBUILDINGS	Recessed astrade Grillwork cal/Asymmetrical Simple/Complex Ornament ures: prdumuted al/Varied LANDSCAPING 6. Footage of structure from street Property has feet frontage on street
PORCHES: 1 2 3 4 Portico Balcony ROOF: Ridge Gambrel Flat Hip Mansard Tower Cupola Dormer windows Balu FACADE: Gable End: Front/Side Symmetric Entrance: Front/Side Centered Double Feat Windows: Spacing: Regular/Irregular Identical Corners: Plain Pilasters Quoins Obscured OUTBUILDINGS	Recessed Instrade Grillwork Instrade Grillwo

NOTE: Recorder should obtain written permission from Commission or sponsoring organization before using this form. (See Reverse Side)



FOR USE WITH IMPORTANT STRUCTURES (Indicate any interior features of note)

Fireplace

Stairway

Other

GIVE A BRIEF DESCRIPTION OF HISTORIC IMPORTANCE OF SITE (Refer and elaborate on theme circled on front of form)

VOI.TIL

393 Essex Street.

RATING: ONE. PERIOD: PRE-PEDERAL.

as this structure historically significant

The Lindall-Sernard-Andrews house built during the 1740's by Judge
Lindall, is the second excellent example of the large gambrel roof
house of this period on Essex Street. The exterior has remained more
or less intact; the pre-Federal window caps are still on the sides of
the building, but have been replaced on the facade; the pedimented
front entrance has remained. Early photos show a handsome fence which
is gone now. This was the home of the Reverend Thomas Barnard, pastor
of the North Church, who played an important role in "Leslie's Retreat"
in 1775 (See North Street). It was later the home for many years of
John H. Andrews, Esg., and his son, Captain John P. Andrews.

BIBLIOGRAPHY

Original Owner:

Deed Information: Book Number

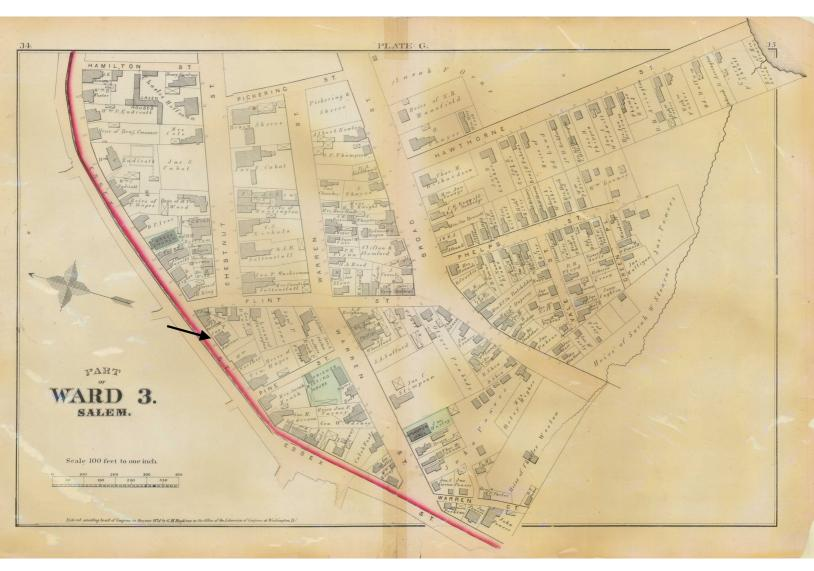
Page

Registry of Deeds



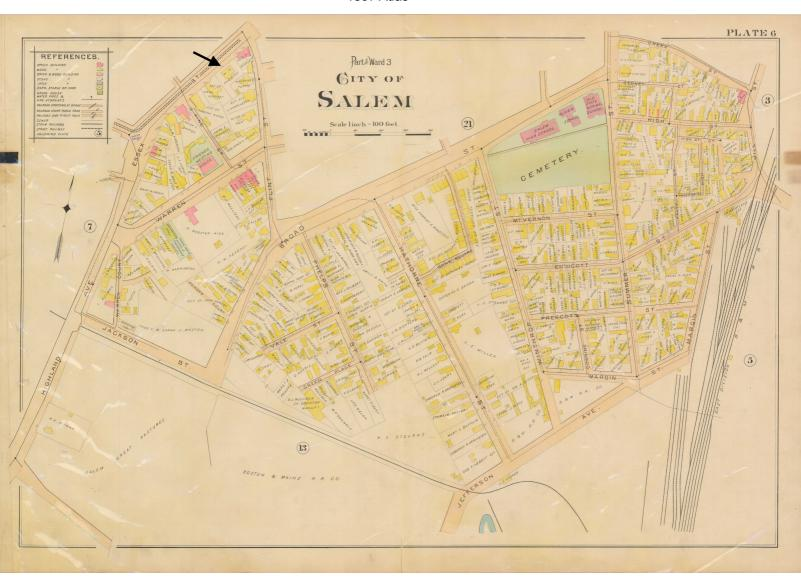


1874 Atlas

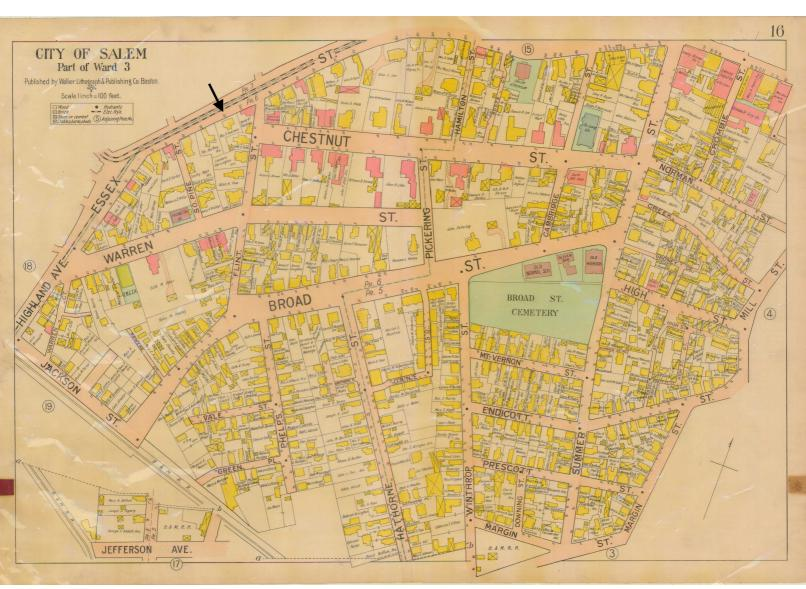




1897 Atlas



1911 Atlas



Will warrant and Defend of Same to and for the Said Joshua Beans his hiers and as frights against all guesons whomsoever forever In Willings whomsoever forever In Willings whomsoever forever In Willings where of of Said Will Flint and David Flint in John Scale June 25 1737————
Signed Scaled & in presence of us

Sohn Hingingon John Higgingon June 8 David Flint & Beach Short Severally acknowledged that to be their free Dead . By ore In Higginson & Seace

Central

Wond David Flink to Sim! Lindal Est red on record June 25 1137 TO all Figle to whom this greent Deed of Sale Shall Some Wes Think

of Salemin of County of Your inst growince of if Mas Bay in Hew Infland Brichmaker Oncofy to ofy laft Will and Istament of David Flint of Salem Woresaid Der Sundelh Greeting Vinowyle That Whereas of Monourable his Majestie, Superious Bourt of Middle had at Openich in and for of County of year on it Subrid tuesday of May anno Dominio One Thousand chern hundred and Thirty Leven Dis on of getition of y Taid Wes Slint authorized and impower the Said Wes Flint Accentor as aforeshed to make Sale of aprice of and in Salem Aford Commonly balled on known by it orance of it brickhila feild and to rapand freute algood Deed or Deed in flaw for Same how income That I go Wmy Think 230 as Aforgaid for and in Consideration of Sum of two hundred and twenty five growns in Bills of publich bredition this province to one in hand well and truely paid by Tim Lindall of Jalem afores Ent the Rucept where of Thereby acknowledge and my Self therewith fully Salified Contentio and paid and thereof and every grand thereof by these presents forevers Acquite Exonerate & Dipharge Said Tim Lindal his hier, 12 1 10mg Have given granted Cargained and Sols and by these presents and by bitue of if Goresaid Order of Superious Court Sy Said Wes Flint Let as four Do give grant Sell Mien Afriga Over convey and confirm to Tim Lindall Youraid his him and Upiges forwers a nartor quice of it's Brichhila feild Containing about two aver & Three quarters & twenty pole butter Hounded as follows but Beginning at it Northerly Corners of Beauts Barn thine on y barn Heavy , Land Seven poles and eight foot South Thirty One Degrees East to aborners thence East thirty One Degrees North three foot and Sir Inches to aborner thence five pole and light foot South thirty Three Degree, East north, on y Land of Beans and narthy on it High Way I lead, into a Great Gafture thence by a Said Thigh Way as a fence or Stone Wall runs two pole eight foot and Sip Inches to letake in of Stone Weil thence con ware of land South lighty four Degrees thirty Minit West

B. 146.

123 On I land of Cruft to the take in Stones Thence on a Cour of Cruft South twenty degras Tait to Ustake in y Stone Wall thences up of Itomo Wall run, about Secunty One Degree West on y Land of Graffand Blang twenty one note and fourteen foot to Corner of y Stone Wall in if Great ya flure thence as if Stone Wall runs egainst it Great yafture cighteen pore and Six foot to Buckgood Land thence ony Land of Buchford Horoter as & sence runs North Sixty Three Degrees Last Swenten pole and Vine foot with it day of about five foot theme one Bufam, Land as if fonce takes five pole to it Land of alleb Gardner thence South thirty five Degree East on y land of Said Gardners four pole five foot and Three inches hence on y Land of fail Gardner South fifty Thine Degrees thirty Minuts Last three grote and fifteen foot to attake thence one Gardners Land North thirty Seven Degres thirty Minutes Last to your of & Barn first mens timed Or however Chowise butted or bounded or reputed to be butter and counted (the Said Land haveing being Hotified and fofted up as y Caw Directs) together withat fines privileges and applicances thereinto any manner of Wayes applianing and belonging So HOUG I TO HOW all wabove and before mentioned & granted primites with of applenances and priviledges unto the Said Tim Lineall his livy Helfinges forevers to his and their only Sole proper benefit and behoofe from hence forth of foreverno Absolutely without any manner of & ordition Redemptions or revocation in any wite and Staw Wy Flint Say Oforesid Covenant by there greents to and with it Tim Lineal by hier and afrigny in manner following that is to Say at it time of it meeting have and water of Delivery of these presents by Virtue of of Goresaid Court Over I have good right full power and lawfull authority to Sell Honvey as aforgain and That w Said Time Lindals his heir and afign, Shall and May by forces and virtue of there of sents Lawfully and greaceasty have led use Occupy for be fo and Sujoy of above granted bargained gramifes with of apptenances thereof as agood purband indepenble State of inheritance in few Simple free and Clearly acquitted Geomerate & Dipharge of and from all and all manners of ther and former gifts grants buyen Saly Leaves Releases Mortgages and Executions whatsoever it might one Could in any manner of Wayy make Vas this present Deed of Sale and Fur the more Ido by these presents for me my him I and and Cond Covenant and grant to warran and Defin all of above grantes and bargaines premises with it applienances unto Said Tim Lindal his heir and afrigny against of Caroful Claime of any persons or persons whomsoever from time to time and at all times forwer hereafter Millitry where of I Said Wes That together with my prother David Shint of Marblehead in Said County of liper fishermon Coelecutors with one in Estimony of his full I free Consent to it above bargain and Sale have hereunto Set Cur hand, and Scale twenty fifth Day of June amo Domini Come Thougand Leven lundred and Thirty Seven Wes Funta Scal Signed Scales D'in presence of David Flint & RScal, To: Orne Jun In Higginson June &

Joshua Beans to Wel Gardner Recon Record June 25 1737

To all Jufile to whom there present shall come Greeting Know withat I Joshua Bean of Salem in & County of Eper Merds man with & Conventor Mary my wife For and in Consideration of & Sum of Twe Shillings to me in hand before of mealing here of well and trucky plaid by abel Gardner Juntof Salem Oforefair Blackmath the receipt where of IDo hereby acknowledge & my Self therewith fully Statisfied and Contented and there of and of every part and parcel there of Do I ponerate aquito and Dipharge him the Said alle Gardner his heirs Ist and and forever by there presents State given granted bargained Soto aliened Conveyed and Confirmed and by these presents do freely fully and absolutely jue grant bargain Sell alien Convey and Confirmento him the Said abel Gardner his hier and afry forwer abertain angles of Land in Salem Gorgaid bounded last notherly on y Country road there measureing thirty Nine feet Westerly on Land of y Vaid abel Gardner Letending from of toas Uforward to it North Tide of my barn Southerly on my Said barn and Land according to of Bange of of North De of my Barn to it row you are aid To Hall & To Hold it Said grantes Hurgained gramifus with all of apptenances priviledges and Comodities to oblame belonging or in any wise app taining to him of aid abel Gardner Jung his heir and afigns forever to his and their Caly groper less benefit and behoofe forwer and wataid Joshus Beaus for me my heir to and lond To bovenant gromise and grant to and with the Said abel farour his heirs and afrigny That before it invealing here of Sam the true x Soleren Lawfull Owner of of above bargained premises and amo Lawfully Seized and no pepeled of & Same in my Gun groper right as agood perfect and Wrotately I state of inheritance in few Simple and have in ony delf good right full nower and tawfull luthority to grant bargain sell Convey and Confirms Said Cargained greenifies in manner a afore aid and That the Said abel Gardner his heirs and afrigny Shall and May from time to time and at all times forever hereafter by force and bertue of these presents Lawfully neaceably and Livetly Have how use Genery To sepand mjoy of taid Dentine and bargained greenifes with of applicancy free and Clero and freely and Clearly aquitted Lonerated & Difehavyed of from all and all manners of formers or Other gift grants bargains Jales Leaves Mortgage, Wills Intailes Toyntures Downies Thog ments bounting or moumbrances of what name at Mature Sowers & Might in any measure or

To all people to whom this prefent Bill of Sale shall come I adid Roper of Saler in the Country of offer Inn holder fend greating . Know ye that I the fair IL Winthoop David Ropes for & in Confideration of the Jum of fifty eight pounds four Milling & two prence to me in hand well & Truly paid at or before the enfeating a delivery of the fe prefents by Thomas Lindall Winthrop of Boston in the country of Suffolk merchant the receipt whereof I do hereby acknowledge of am therewith fully of entirely fatified of contented, have granted

bargained & fold & by the fe presents do grant bargain of fell unto the faid Thornas all that building of dwelling house erected of finished by med fand ing K being uponthe land of the for Thomas formerly rented by me & near the dwelling house of our ashby in the freet leading round by the whaves in Salem aforefeld. To have & to hold the faid granted I bargained house or building & the appurtenances unto the faid Thomas I his hein executors administrators or afrigues to their only proper lye

benefit & behoof forever, and I the faid David Kopes do avouch myself to be the true of lawful owner of the faid houfe of Guilding of app. and

have in me full power good right of lawful authority to diffroge of the faid house & Building of appr in manner as a frested; and furthermore

I the food David to hereby covenant of agree to Warrant of defind the for houf of bulling of app against the lawful claims of demands of all

perform whatfrever worth him the faid Thomas of Rorally acquit of difcharge him of all Damands of whatever nature or Rind to the data line

of . In witness whereof I the fall David Ropes have hereunts fet my hand of feat the twenty fourth day of August anno Domini one thousand

feven hundred of eighty five. David Ropes & a feat

Signed fixed of delivered of 15 Sept in preferee of

Specifo Me Decr 19.1786 of recorded of examile by John Pichering Rug

I L. Winterp , Tinow all Men that I Thomas Lindall Winttrags of Boffon in the County of Suffolk

315 Winthon Merchant in confideration of lighteen hundred pounds lawfil money to me in Rand paid before the feating of delivery hereof by Francis Bayard Win-Throp of the fame Botton marchasit the receipt whereof I hereby acknow-13.73 L122

Cedge do by thefe prefents grant bargain fell assign & convey to the fall Francis Bayand Winthrop a certain piece or parcel of land in Salem in the County of Spex, containing by eftimation about two Acres & three

quarters of an Acre Geing near the dwelling house of the late Thorndike

Procter dec & known by the name of Lindall, brick-Riln field. all eight Common rights of Shares in that division of the Common lands of Lin the

found Salern called the great profters. also a piece of land what I flat with the whichoup & other building, thereon, the wharf land & flate containing about

half an Acre Counded as follows beginning at the northwest corner of a war.

house formerly Bowditch's now or lately the property of youthan Ropes . Thence as the funce flands wefterly about thirty one fect ten inches bounding northerly on Moronys land thence about eight fact five inches foutherly in a traight

line with the fence bounding wefterly on the Burying point to called, There

as the sence stands somewhat westerly of south about twenty eight feet of a quarter to the warchouse, the cafterly Corner of which is about five feet & cleven inches to the easter ward of the faid fence thence on the north fide of the wavehouse forty feven fort y six inches thence to the corner of a stone wall formerly major ticker's but now or lately Daniel 411 Hays forty two feet six inches bounding on the soid land called the burying joint then beginning at the northwest corner of Mesaid warhouse formerly Dowditches the line runs Southwesterly on said warehouse & fence to the highway & acrofs thesaid way South erly by the frot where a locust tree & a stake formerly stood on Nowdithe land for a continued straight line over the flate to low water mark bounding easterly on land formerly the said Bowditches but now or late the said Jonathan Ropes's then beginning at the said corner of the stone wall afore mentioned the line nuns Southerly or South westerly acrofs the so highway over the flats to low water mark bounding westerly on land formerly Inajor Hicks's but now or latels, the soid Daniel Machays & southerly on the south river so called with the privileges & appur terrances. also a meforage blowement in delem aforesaid now in the occupation of the Acr Thomas Barnar containing & comprehending one acre of land thereto adjoining bound ing on the highway westerly on Walter J. Bartletto land Southorly on Royces I land & easterly partly on a publish way by artly on land of Metcalf Bichford & others with the buildings & the app. " the promise; being the same that were devised to the said Thomas among other extate by the last will brestance it of the Honourable Timothy dindall doe To have & to how the same with the priviledges & appointenances to the same belonging to the said Francis Dayard Hirthrey his heiro & afrigues forever to his & their only use & behoof and I do covenant with the said Francis Bayard Wirthrop his heirs and assigns that I am lawfully soined in fee of the premises that the are free of all incumbrances that I have good night to soll and convey the same to the said Francis to hold as aforesaid better & will warrant & defend the same to the said Francis Bayard Win Throp his heirs & aprigns against The lawful claims bedemand, of all persons whatever and Ilizabeth wife of the said Thomas in consideration of five Millings paid to me by the said Francis the roceint where of tak nowledge do hereby grant a high branney to him his heirs &assigns all my right btille to dower in the premisor In testimony whereof we the said grantors hereto put our hands theat, this cight centh day of December in the year of our dord one thensund seven hundred & cupty six the words or lately bounding northerty Evonthorly on y south river so called being first interlined Thom Littin Throped a deal Clicabette B. Butterey Salar · office a December 15: 1780 he within named Moman & Whichtory a Amountedger the within instrument

have good right to sell and convey the same to the said Philemon Chandlor his heirs In for over and that I will warrant and defond the same premises to the Milemon Chandler Ris heirs and afrigers forever against the lawful claims and and demands of all persons. In writings who word the said William Chandler jun have hereunte set my hand and seal this thirty first day of triguest in the year of our-Lord one thousand seven hundred and ninety five The words are igned realed and delivered in prosence ofus William Chardler Jam ! Phillips, Abiah Holbrook _ Spex p Sept 1. 1795 Then the abovenamed William Chandler jun acknowledged the above Instrument to be his free act and Deed. Dec. 12-179 & Brecorded & examily John Pickering Regn Som Phillips Justice of the prace Know all mon by those presents that I Joseph Cutter of Newbury part in the County of spex in consideration of the Sum of sight hundred & forty pounds lawful Boutlety Bartlet of the same newbury port jun Morchant the receipt whereof I do hereby acknowledge have given granted bargained sold conveyed and confirm to and by these presents do give grant bargain sell convey and confirm unto him the said Richard Bartlet jun and his heirs and afrigus foreve, a certain Dwelling house in said Newbury Fort with about twenty four rods ofland under and adjoining the same bounded north costorly on morrimach street and their Measuring about sixty six fect southeasterly on land of the hein of John Stone Southwesterly on land of the said Bartlet and northwesters on Market street and there measuring about ninety five feel it bein The same tract of land part of which was devised to Abigail Cutter wife , David Cutter by Joseph Athins Esq and part of which was conveyed by Beng Titeomt to William Athins begins To have and to hoto the above barg -ed premises with all their priviledges and appurtenances to him the said Richard Bartlet jun and his hein and assigns to the sole we of him the said Richard Bartlet junt and his heirs and afsigns forever and I the said fosoph Cutter do formy sel my hoirs executors and administrators covenant and engage to and with the said Richard Bartlet jum and his hein executors administrators and assigns that at the time of the delivery herrof I am lawfully seized in fee simple of the above bargained premises that the same are free of all incumbrances That I have good right full power and lawful authority to grant bargain sell and convey the same to him the said Richan Bartlet jun and his heirs and assigns to have and to hold the samein man ner and for the use aforesaid and that I and my hein will warrant in James and defend the above bargained premises to him the said Richa ord Bastlet jun and his hein and a figns forever against the lawful Claims of all persons and Alice the wife of said Joseph Cutter doth hereb release and give up ther right of dower in the said granted gramises In witness whereof we the said Joseph and thich low hereunto set our hands and Scals this touth day of March in the year of our Lord one Thousand swen hundred and hinety five - , goseph Cutter & a Seal Joseph Cutter Vasial gred realed and Holivered in presence of Mice Cutter Valeau Wiel Like Wir W. Front Hox fo March 10.1795 The above named Joseph Cuttor & Alice Cutter personally acknowledged the foregoing instrument by their signed Not Tike Just Pac before me to be Their Dad. Josefo Ru? Ded. 12.1795 & recorded bexamily John Sichering Regr. Know all men by these presents that I Francis Bayard Winthrop of New York in The County of New York and State of New york Esquise in consideration of two thousand five Sundred Dollars paid me by Benjamine Carpenter of Salem af ales in the Country of liger and Commwealth of Mapachusetts mariner the receipt whereof I do hereby acknowledge

do here by give grant sell and convey unto the said of enjournin his heirs and afrigns forever a certain dwelling house in said laten with and under mo Spoining the same with all other buildings on said land which land is bounded as follows beginning at the north easter by corner thereofly the main street or Speastreet and by land lately Mitcalfs then running westerly bounding northerly on said street then bounding westerly on land lately Walter Price Bartlets now Josiah Austin then Southerly on land of the heirs of Nathaniel Ropes to go deceased then casterly on a back lane so called then northerly on said land lately Metialfs and then castorly or said land lately Metealfs till it comes to the bound be gan at which Istate hereby conversed was formerly the property and mansion tweeses Timetry Lindall Esquire deceased. To have and to hold the same to the said Beryo -min Carpenter his heirs and aprigns to his and their useand behowf for eve and I do cover ant with the said Benjamin his hein and assign that am lawfully seized in fee of the premises that they are free of all ince brances that I have good right to sell and can very the same to the said Berijamin to hold as aforesaid and that I and my hair will work - rant and defend the same to the said Bon jumin his heirs and a fright forever against the lawful claims and demands of all persons In witness The said Francis Bayard Winthrop with Phoberny wife who consents hereby to quit all dain to Dower in and to the Istale conveyed by this Deed have horunto set our hands and reals this Thirtieth day of November in the year ofour Lord Seventeen hundred and ninety five From Bay Winthrope a Seal ligared sealed and delivered in presence of Phile Winthroj V Madeal William Winthrop, Robert T. Remble State of new york for City and Country of new york December 2. AD-35 Then personally appeared Francis Bayand Winthrop & Thete his wife Signers and Tealers of the within written Instrumend and Seven a chnowledged the same to be their free act and Deed. before me In Scese Interpolitic done office Escris Rec. Dev. 15.17.93 Vrecorded & exam, by John Richering Regn Know all men by these presents that I Northan Read of Danven in the Country of bleck gentleman inconsideration of one hundred and

Read To masor

Know all men by these presents that I Nathan Read of Danven in the Country of black gentleman inconsideration of one hundred and the Country one dollars paid me by Thomas Nafor of Salon in the ninety one dollars paid me by Thomas Nafor of Salon in the principy aforesaid merchant the receipt when of I do hereby acknowledge do hereby give grant sell & convey unto the said Thomas his heis to a fright forever a piece of land situate in North Fields so called in a fright forever a piece of land situate in North Fields so called in said Danvers containing about three acres & one hundred of four said Danvers the road heap of stones by the stone wall upon the westerly side of the road heap of stones by the stone wall upon the westerly side of the road heading from I alem to the New mills so called in Danvers & maing leading from I alem to the New mills so called in Danvers & maing westerly about sunction wisterly wound wortherly byland of Margaret Ropes about sunction winds to a ing northerly byland of Margaret Ropes about sunction theme heap of stones Barriland thome heap of stones Barriland thome five rods & about four feet to a heap of stones by the wall thence runfive rods & about four feet to a heap of stones bythe wall thence runfive rods & about four feet to a heap of stones bythe wall the heirs of the late nathanical symbonds about twenty eight rods & a half to

to them and their only use and behoof forever, all we do covenant with the said Jainer Alley his heim and assign that we are lawfully first in fee of the promise, that they are free of all incumbrances that we have good right to fell and convey the fame in manner as above and that we will warrant and defend the fame against the lawful claims and demands of all perfore In witherf whereof we have Tureunto fot our hands and feats the thirtieth day of November anno Domini 1795. Edward Phillips Signed feeled and delivered in progence of us } Uncleth Phillips John Carnes Many Carnes -Eflexy Lynn Dec. 7-1795 personally appeared Edward Phillip, and Elizabeth Phillip, his wife and acknowledged this Inftrument to betheir voluntary ast - before me John Carnes Jus Pacis theap Red Deer 16. 1795 & recorded & examined by John Fickering him Know all mon by thefe prejents that I William Goodridge of the town of Beverly Cordinainer in the country of these do for and in confideration of the fun of fifteen pounds lawful money to me in hand paid by my ounkel Samuel goodridge of the town of Beverly in the country of lifex gentleman before the delivery hereof, the receipt whereof I do hereby acknowledge and to be fatisfied and paid have released remifed and quit claimed unto the faid samuel good ridge and to his heir and assigns forever alling right share divid and portion and proportion that I have or ever ought or might have in and unto all the real and performal estate of all kinds whatfower, that was my hor grandfather Samuel Goodridgers late of faid town of Beverly gentleman deceast. To have and to Rold the famewith all the privileges and appointment these unito belonging to him the faid Samuel goodridge and to his hein and afrigu forever and I do hereby debar my felf my heir, and execution and administrators or of them of and from any fewther right challings or demand for the fame or any part of the faid deceased estate in and for or under metho faid william goodridge - whereof I do hereunto for my hard and feal this twenty winth day of July one thousand seven hundred and ninety five - - William goodridge & a feal Signed fealed and delivered Efreces July 29-1795 Then the within norm William Prodridge for Batchelon gr perforally acknowledged thewithin Instrument to be his free Calco & Batchedon _] Des - Jos' Batcheder for Justice of the peace Effects Acc Dect- 16-1795 & recorded of examine by John Richering Rosp

Know all men by thefo prefents that I Benjamin Carpenter of Saleminthe County of Efrex mariner, with the confert of Abigail my wife who guits all claim to dower in the eftate fold & claim quitted by this deed in confidenation of two thousand five hundred dollar paid me by Thomas Barnard of Salin aforegaid clerk, thereceipt whereof I do hereby acknowledge, and for diven other good causer and consideration me herewite moving do for my felf and my heiss vening release fell and forever quit claim into the fait Thomas Barnard his hein and apigne. a certain dwelling house in faid Salem with the land under and tojoining the fame with all other buildings on faid fand, which land is bounded as follows, beginning at the northeafterly corner there. of by the main-street, or effect freet, and by land lately morcalles, then running wefter a bounding northerly on faid firest, their bounding westerty on land lately Walter Frice Bartlets now Josiah Austin , then foutherly on land of the him of Hathaniel hoper Efy deceased, then cafterly on a back lane, so called, then northerly on find land lately Metculfs, and then cafterly one faid land lately Metcalfo till it comes to the bounds began at - being the fame Eftates which Francis Bayard Winthrop fold and combeyed to me by his deed dated the thistieth day of Now ember last - and all which I now release and quitclaim to the fail Thomas . Barriard together with all the estate right title witerest use property claim and demain what soever of me the fail Bonjamin Corpenter which I now have or at any time heretofore had of in and to the aforementioned premises with the appartmances or to any part

Carporter To

thereof or which at any time heredefore has been held used occupied or enjoyed as part or parcel of the fame - 30 have and to hold all the afore released premiles, with the apprentanonces to him the faid Thomas Barriard his hein and afrigue forever with the reversion and reversions remainder and remainders thereof, or any part or parcel thereof forever. So that neither I the faid Benjamin Corporater nor my hear, nor any other perfore or perford claiming from or under me or them or in the name right or ftead of me for their fhell or will by any way or meant, have, claim, challenge, or demand any eftate right title or interest of in and to the aforefaid premise with the appurturances for any part or parcel thereof forever. In witness whereof we the fail Benjamin Corpenter & Migail Corperter have Revents fet our hands and feat this fifteenth day of December in the year of our Lord one thoughing feven hundred and rinety five -Benja Carpenter Signed foodled and delivered in prefence of in ? Abigail Carpenter & a feal Stephen Ofform Richard Ward -) Efrex for Salon December 16. 1795 Then Bergamin Carpenter of Aligaic Carpenter acknowledged this Instrument to betheir free Dod - Bofore Hickord Stand Justice of the peace-Elea of Ace Dec. 17-1745 & recorded a comming by. John Dickering Ref Finow all Men by these projects that I fideon Forter of Andover in the Country of Great Commonwealth of Mafrachufette yeamon for the fun of ten pounds to me paid by somuel Phillips of Andover aforefait Effe & other confiderations me thereto moving have, releafed & quit claimed & by these presents do velease of quitelaim with the fail Phillips his hier ofin, tell my right title interest oftale of demand in of upon a contain tract of land in the fourth parish of Andover aforefail, & lying on the northerly fide of the road bodyfrom the house lately owned by Deacon Zebediah Abbots to Billerica, & part of fail tract formerly called Lovejoys Cove, containing by eftimation about two three & an half, bounded as for lows, begining at the fouthwesterly corner at a stake standing by thowest side of the water course carrying the water into the tan-yard that is descripting the fail tract & by the road abovernentioned, thence norther by about two poly & three fifthe of a pole to a Stake by land improved by Timothy Frye; then flill northerly about one pole or one fitt. of a pole to a stake, another bound of land improved by fair Trye, thence westerly about two poles & four fifths of a pole to a stake another bound of land improved by fail Fryethine northerly about twenty poles to a stake a bound of William Hawley's land thereweafterly by fund Hawley's land about ten poles to a stake another bound of fail Howleys There foutheafterly by land lately Capt" Richard Staceys about eight poles to a Stake, a bound of faid Staceys land, thence eafterly five poles to a stake standing in the meadow by find Stacey land, thence fourtherly about fifteen poles to a stake standing by a vivulet on the westerly sides, thence westerly on the road fifteen pole, to the bound fint mentioned To have and to hold the above released premise to the faid Samuel Phillips his here & afisigns to his of their use & believe forever, and I the fail fideon toster covenant with tho faid Phillips his heirs a afrigm that I will warrant & defend the fait premite against the lawful claims of all persons claiming from by or under me - In witness where of I the fail Tidean Foster with Elizabeth my wife in token of her relinquishing her right of dower in the premises have hereto fot our hands a feals this fifteenth day of august in the year of our Lond seventeen hundred & ningty five gideon Foster & a feat, Signed fealed & delivered in profence of Elizabeth Foster da feals the word "foutherly" above the first line from the bottom of the first page being interlim before Signing Jorhua Holt Sarah Forter Effect Dec. 15-1995 Then Gideon Foster & Elizabeth Tother perfonally acknowledged The foregoing to betheir free Act & Deed _ Geforence Joshua Holt gost peace Meal Red Dec 17.1795 & recorded a exam Gy - Josin Pickering Reg Just Peace Iforegoing to betheir free Act & Doed -Know all Men by the preferth, that I Builey Bartlett of Huverhill in the County of Efec fand Comonwealth of Mafrachufett If in confideration of Ninety pounds lawful money said by Joseph Atwood fur of fail Haverhill baker - The receipt whereof I do hearly acknow fledge do hereby give grant fell and convey unto the fail Joseph Atwood for a prece

Bartlett to

Foster.

Phillips

LANOUL all MEN by threse Presents That I Lois Bonnard Take of Jalen but now of Andover in the County of Essex and Come monwealth of Mafradusetts widow in consideration of six Thou John H. Anovens and gifty dollars to me paid by John Hancock Androws of Julem! in said County Muchant, the receipt whereof Idohardy admowledge in berry give grant sell and comey unto the said John Whatrews his theirs and afrigus forever, a certain lot of land situated in Salem aforesaid +-sourceded as follows, to wit, beginning at the Northeasterly corner thereof on bosess street and by land farmerly of Meteral, now in the improvement of The widow Dediford, then running westerly and bounding rootherly on Essex Street toland of Justal stristin, then running Touthury Houndary westerly onland of said another partly and partly on cano of Jabez smith. to warron street, then running basterly and bounding toutherly on Warren Street till it comes to Flist Street, then running Northeasterly for Hint street toll it comes to land of James Odell formerly Medcalfs, then running westerly by this land as far as the same runs, then turning and running northerly partly by said O'dell, and partly by land improved by said Bedyord formerly Meteralfatil it wines to the first bounds on Essex Street aforesaid or however otherwise bounded, being the same premises which Francis Bayard Winthrop conveyed to Benjanin, Carpenter. by this deed dated November 30. by 95. Hecorded in the Registry of deeds Book 1159 Leaf 208. and which the said Curponter conveyed to the late dev Doctor Miornas Barnard by his deed dated December 15. 1795. Recorded in the Re-Egistry aforesaid Usovi 160. Leaf 128. and the same which was devised to the Grantsi in and by the last will and Testament of her late knisband the afore named Barnard dec. meaning hereby to convey all the land where for the said Barnard died souzed by virtue of the deeds aforesaid, and while I can daim under the will aforesaid, reference being had to said deeds & Will, "logether with the dwelling house and all other buildings thereon and all the privileges and appointenances thereof. To I ave and To Hold the granted premises, with the appointenances to the said John "HAndrews his heirs and afrigns, to his and their use and benefit forever. and the said Lois Barnard for myself my heirs executors and administ Strators, do hereby covenant with the said "John H. Andrews, his heirs of japigns, that at the execution hereof I am lawfully seezed in see of the Gramises that they are free of all menmbrances, that Thave good right to sell and conway the same to the said John R. Andrews unfer simple, and that I will and my heirs executors and administrators shall, warrant & defind. the same to the said down It. Andrews his heirs and afrigus forever, against the Yourful claims and damands of any persons. In Witness Whereof I the said Lois Barnard have hereunts set my hund & scalthies mindeenth day of May in the your ofour Lord one thousand dois Barnard --- seal eight hundred and lifteen. Signed scaled & dolivered in presence of us, the word street "interlined before 1 Abijah Fuller Joseph Rittredge I signing and sealing. _ --

- Said : that the fremises were struck of to the Said Williams Center for and Williams Beach for the Sum africaid, at a poublic vendue as aforesain; and that they, the said William Conter Jo; & W!" Bluch offered mosts for the Same, BAN WIATRESS Whereof I the Said Seministrator as aforesaid have hound set my hand and seat this lights day of October in the Spar of dier Level One Coursand Eight -Rundud and thirty two, William Verson, Admit Digned Dealer & delivered They for Does 1th 1839, Then the above in presence of is. Norgeniale Leovejey (named William Forson Porsonally LO. W. Rogers (noknowledged the above Instrumento to acknowledged the above Instrumento by Thin dutsoribed to be firstolintary, thet and duce before me, Danicelly, Rogers Gloncester Doc" 1" 1832, We certify that the consideration of Give Hundred & twenty two dollars & be for pamen in a Doed - gion by William Forder, dolor on botale of b. S. Loberts deed on the Eighth of October 1832, to us the quanters is mot -Correct, it should have been show hundred and low dollars and that roe fraid no more than Two hundred & len dollars for soid Land as as described Liv Said Deed, William Deach Wir Conter, Sunt, They for Received Doct 3. 1832 . Recorded & Examinaty Holl From sy Muca att Alben by this Presents John Pandres What I Ste shin Fling of Salem, in the County of Coster Starton in consideration of the sum of Two hundred & leventy four dellars to me praire by Schut P. Andrews, of said Salen Goute. - man, the receipt whoreof I do houly acknowledge, do hereby give, grante, Sell and anney until the said Andrews the foll-Lowing described price of Leaded, Vitente to Soire Dalen , namely . beginning at the Walk East Corner by Whint Allrect at four fact distant Southerly from the underprining of the Oliver buis liding so called, then Mendering on Said Bluet Sixteen feet-Your inches, then measuring Henthewesterly on other land of Said Andur thirty three feet wine tuches, then Morthwest - only on other land of Said Andrew Mineteen feet Dix inches to doid togg's land and then consing to Said Heat, proundlet with Said under fining and four feet aistant thousand Sorte feet and nine inches to provide begun ato, the lines being mon or less, No Have and to Hold the afore

John P. Andrews, of the City of Salem. Merchant.

in consideration of one dollar me paid by

. Nancy Andrews, of said Salum, Widow.

the receipt whereof & do hereby acknowledge, do - grant, remise, release, and forever QUIT-CLAIM unto the said francy the following described. parech of land in said Fahren and bounded as follows, beginning at the Morthcust corner by Mint Street at four feet distant from the Toutheast city corner of F. Togg's house, thence measuring on said street sixteen feet four increes, thence butherly by the estate of my late father thirty three feet nine inches, then northwesterly on vaid estate of my lube father mineteen feet six inches to said Joggs land, thence by said Jogg's land to the point begun at , this line being forty feet and nine inches and pairelled with the underpinning of said Joggs house and four feet distant therefrom; being the estate conveyed to me by deed from said Flogg recorded Book 267: L. 196:

To Wave and to Hold

all the said premises

appurtenances ther the said & Variey ther heirs and assigns forever .

do hereby covenant

to

And I

with the said Nancy premises are free from all incumbrances done or suffered by me

and enjoy the released premises with the appurtenances without any lawful claim or hindrance or of any person or

persons claiming the same by, from, or under orne.

In Witness Whereof of the waid John D. And was have hereunto set my hand and scal this contract one thousand eight hundred and for the three th day of Capril in the year of our Lord

Signed, sealed and delivered in presence of us, Geo. Hoheatland

John P. Andrews . ..

Essex, ss. april 1st, ____ 1843. the above named bolon I. Andrews.

acknowledged the above instrument to be her free act and deed,

before me, Seo Mohratland _ Justice of the Peace.

ESSEX, SS. Received april 8. 1843. 14m. before 11. ... velock, M. Recorded and examined, by Will Figure 1. Regist

Strow all men by these presents, That I John S. Andrews 284.

administrator of the extate of the within named Nancy Assignment Andrews for value received do hereby transfer assign and thems where so the within mortgage together with the note as J. Andrews companying the same to george Andrews. To have and to hold 03. 425. 131, the same to the said George his heins and assigns forever.

In testimony whereof I have hereunto set my hand and seek this trienty eight day of Tehrway AD. 1853:

Within Mag door a den J John F. Andrews adm. beat.

Brand as J. 28. 1853. Then personally appeared the above named John P. Andrews and acknowledged this assignment to be his free act and deed:

before me. J. H. Nichols. Just of Feace.

Brand deed: before me. J. H. Nichols. Just of Feace.

Ol now all men by these presents That I John Hecher of Sym J. Hecher Massachusetts in the County of Essex in State of oversoid in consideration of four hundred a fifty dollars paid by Jephth. ah F. Woodbury and John F. Woodbury of Lynn aforesaid the neceifit whereof is hereby acknowledged, do hereby give, group bargain, seel and convey unto the said Jephthah T.4 John & their heins and assigns forever a certain piece of land in Said Soyun bounded as follows to wit Northerly on a Court laid out by George Hood, one hundred feet. Easterly on land of George Hood fifty feet Southerly by land of George Hood one hundred feet. Westerty by land of George Hood fifty feet: containing fine thousand feet within the above described bounds, being the same deeded by George Hood to me and recorded Essex County Dods Och 471 leaf 64 and on which I have dug a cellar and our about to build a house. To have and to hold the above grantest premises with the privileges and appurtaneurces thereto-belonging to the said Jephthoto F. 4 John F. their heirs and assigns, to their use and beloof forever. And I the said to

the said Fliram Dincent have hereunto set my hand and seal, this eighth day of August, in the year of our bord eightein humaned and lifty three Signed seals and schious in presence of Joseph Ench? Officer Dincent Seal Sour S. Aug 8, 1863. Then personally appeared the above named Fliram Dincent and acknowledged the above instrument to be his free act and seed; before me, Joseph Cruch Justice of the Deace Office Sour Rev.

Goo, Andrews et at to Inn Notmarcus

See B1255 P.72

DRNOW all Men by these WishMo, That we, George and John D. Americas, of Salam, in the County of Septer in consideration of one thousand sollars and other valuable considerations, paid by Samuel D. Andrews, of Salem abressed, the receipt whereof is hereby acknowledged, so hereby give, grant, bargain, sell and convey unto the said Damuel D. Andrews, his heirs and afsigns, a cortain parcel of land with the swelling house, and all the hills ings thereon standing, situate on Effect street, in Salom aforesaid, bounded and described as follows, ins. northerly by Elsex street, one humbred and twenty eight feet; four mohes; westerly on land of Fora Sorthing Timothy Ropes, and on land recently of Milliam Culley, three hundred and thirty one feet, two inches, Scutherly on Drawen street, ninety seven feet sine inches, controlly on Flint societ, too himson ong seventy let, nine meres, and northerly on land of Stephen Frogg, forty one feet, and easterly on land of said Trogg, eighty three feet nine inches. The whole containing forty five thousand , six hundred and some -ty seven feet, more or less. To have and to hold the above grantes premises, with all the privileges and appurturances thereto belonging, to the said Samuel D. Andrews, his heirs and assigns, to his and their use and behoof former, And we the said granters, for ourselves and our heirs, executors and administrators do coverant with the said Samuel D. Andrews, his heirs and assigns, that we are lawfully seved in fee simple of the afregranter premises; that they are free from all incumbrances; that we have good right to sell and convey the same to the said Samuel D. Andrews, ugueably to an order from the Supreme Justicial Court, authorizing the suit grantors as trustess, to sell suit estic, discharged of all trust to the purchaser, his heirs and assigns forever as aforesaid; and that we will, and our heirs, executors, and administrators shall, warrant and defend the same to the said Samul D. Amereus, his hairs and assigns forever, against the lawful claims and demands of all persons. MITMES WHITLE the said George and John Do Indraws have hereunts set their hands and seals, this with day of August in the year of our Lord one thousand light hundred and fly three. George Andrews Saled, signed and delivered in proservee of the Ho. Hickob, wings to George ? Kolon DP. Andrews Elsex 18, Mug. 10, 1853, Then personally appeared the above named Levige Andrews, and acknowledged the above instrument to be his free act and seed; before me, Inc. Fle. Nicholis Justice of the Douce times to Mich ing 10.1853, 30 m. past 10 AM Mero Form by Sphu. O Froun

good right to sell and convey the same to the said Waters, as gloresaid; and that I will, and my heirs, executors, and ad. ministrators, shall warrant and defend the same to the said Waters, his heirs and arrigus forever against the lawful claims and demands of all persons. In writies whereof, we the Said William Silver and the undersigned his wife who have by relinquishes her right of dower in the premises, have heres auto set our hands and seals this twenty first day of elleany in the year of our Good one throwand eight hundred and fifty fines - William Silver. Executed and delinered infresence of us Ino. H. Nichols with some Frances Tilver. Deal .) Commonwealth of Mass-aclusetts, Essex. ss. May 22. 1855, Then personally appeared the above named William Educa and acknowledged the above instrument byhun executed to behis free act and dead, -

before me, Jno. H. Nichols, Justice of the Feace, Essexus Rear May 23, 1855, 3m. before 3 F. elb. Read Vexand by Gran 6 Brown 625

J. F. Andrews Thowall Men by these presents, That I folm J. Andrews

J. Exidences of Salern in the Country of Bossey in consideration of eighteen

Rundred dollars paid by George Andrews of said Jalanthe

receipt whereof is hereby acknowledged, do benefy give, grant,

bargain, sell, and convey unto the said george Andrews

his heirs and assigns, the lastern and of a dwellinghouse

situates on Essey Street in said Salern numbered three

hundred and ninety three, authorizing the said George

chidrews to hold in common and undivided that pavel

of land described as follows viz, commencing at the North

Easterly Anger of Said land, there running Westerly severity

five feet by Essey Street in said Jalen, there Southerly swenty

five feet and six inches by land of Barnel J. Andrews, there

Easterly seventy feet by land of Barnel J. Andrews, there

Easterly seventy feet by land of Barnel J. Andrews, there

Easterly seventy feet by land of Barnel J. Andrews, there I says

unglity three feet and nine inches by land of Staphen Jogg

good right to sell and convey the same to the said Waters, as oforesaid; and that I will, and my heirs, executors, and ad. ministrators, shall warrant and defend the same to the said Waters, his heirs and arrigus forever against the lawful claims and demands of all persons. In writies whereof, we the Said William Silver and the undersigned his wife who here. by relinquishes her right of dower in the prairies, have heres auto set our hands and seals this twenty first day of ellay in the year of our Good one thousand eight hundred and fifty fine, William Scher. Executed and delivered Frances Siever. infresence of us Jno. 36. Nichols Deal .) Commonwealth of Mass-achusetts, Essex. ss. May 22. 1855, Then personally appeared the above named William Educer and acknowledged the above instrument byhem executed to behis free act and dead, -

before me, Jno. H. Nichols, Justice of the Peace, Essex & Rear May 23, 1855, 3m. before 3 F. M. Rea Vexan by Gran 6 Brown 66,5

J. F. Andrews Thowall Men by these presents, That I folio I chudrews of Salem in the Country of Bossey in consideration of eighteen hundred dollars paid by George Andrews of said Salemethe receipt where f is hereby acknowledged, do hereby give, grant, bangain, sell, and convey unto the said george Andrews his heins and assigns, the lastern and of a duellinghouse situates on Essey Street in said Salem numbered three hundred and ninety three authorizing the said George Andrews to hold in common and undivided that panel of land described as follows viz. commencing at the North Easterly Angle of Said land, there running Mesterly severty free feet by Essey Street in said Salem, there southerly severty fine feet by Essey Street in said Salem, there southerly severty fine feet and six inches by land of Samuel J. Andrews theire Soys

the alrumally

becauseful spired and since are steen successions surpresses. assigna general subject bevertliebe ente the right and equity of the edernition of the within morned darmed De Williams hishard Learn using it is the restricted to the said busicensus Accounts set in Vaccedo and approper one seals Ust 23. LOCAL BELIEVE to IV IVE Jum a Bradery fallent Day to pulle . Alfrhense for Robinson . It Potts knowing to said to Junes Laurung . . . Ekemple hich . It it Blake to fas Lewing , hermanneath of Massachusetts diffall is bet 30 the rather presently appeared the above mound damed as Mondbury Truster and asknowledged the fevering insummed today this free not and doed Before me a Selblube fusion of the Kenan lessy in Vier Lee 3. 142. 22 infrast willing the high Ephon Boun Bros-

. He now all men by these Bresents I that I Barralmi Lang & Randrews. of Word on in the learney of Suppolls. Execution of che will of Georgealling the late of balen in the learney of these and learnemente hof Massachusetts decensed Testale, in consideration of undeleng fined by john herredrens of said balans the receipt whereofished . by acknowledged do hereby remise release and foreme Link blasm unte the said folise Relevances his heis and assigns attalier with will and interest of the sund yearge andrews in and to the Gaster , and gar develling house detrate in lessy Street in said dales in fand munitimed there humand and sinely there in said Esseption together were to that purcel of hund hade in an inner and und indelet with the said formal lundrens and chainsted as followed sugarme preserving while bouleasterly angle of said band thence remainguist-, esty security for a feet by since Essey Streets themsedent herby senesty fine feel and six inches lepland of Samuel B. andrews a themesale enty severity feel of lund of Janual Gelendrend there Mereturly lightly . three fact and rive in his by land lute of Stephen Togg to place oplaying

the alrumally

becauseful spired and since are steen successions surpresses. assigna general subject bevertliebe ente the right and equity of the edernition of the within morned darmed De Williams hishard Learn using it is the restricted to the said busicensus Accounts set in Vaccedo and approper one seals Ust 23. LOCAL BELIEVE to IV IVE Jum a Bradery fallent Day to pulle . Alfrhense for Robinson . It Potts knowing to said to Junes Laurung . . . Ekemple hich . It it Blake to fas Lewing , hermanneath of Massachusetts diffall is bet 30 the rather presently appeared the above mound damed as Mondbury Truster and asknowledged the fevering insummed today this free not and doed Before me a Selblube fusion of the Kenan lessy in Vier Lee 3. 142. 22 infrast willing the high Ephon Boun Bros-

. He now all men by these Bresents I that I Barralmi Lang & Randrews. of Word on in the learney of Suppolls. Execution of che will of Georgealling the late of balen in the learney of these and learnemente hof Massachusetts decensed Testale, in consideration of undeleng fined by john herredrens of said balans the receipt whereofished . by acknowledged do hereby remise release and foreme Link blasm unte the said folise Relevances his heis and assigns attalier with will and interest of the sund yearge andrews in and to the Gaster , and gar develling house detrate in lessy Street in said dales in fand munitimed there humand and sinely there in said Esseption together were to that purcel of hund hade in an inner and und indelet with the said formal lundrens and chainsted as followed sugarme preserving while bouleasterly angle of said band thence remainguist-, esty security for a feet by since Essey Streets themsedent herby senesty fine feel and six inches lepland of Samuel B. andrews a themesale enty severity feel of lund of Janual Gelendrend there Mereturly lightly . three fact and rive in his by land lute of Stephen Togg to place oplaying

one thousand eight hundred and eighty nine. sonerery in belose and benjaid W. Sage Hount lose Lismos art you Boul of remark, & L of Bidney G. Breed o than your exceler fulered been evodo ent in beman noiter that be a securery believed evolo all at bus in justices an I When, In Whereas whereaf I hereto act my hand and seal this twenty-third day of guly in the year one thousand eight hundred and eighty-nine. games bs. Baul Commonwealth of Massochusetto. Essex 88. July 24 # 1889. Then Wesnings. at hurt spar. a baman swods and bewaryja jullanaared boul and achimentedged the foregoing anotherment to be their free betand deed, beforeme, a. O. Oslood, quelice of the Beace Barexee Bach guly 31,1899, 45 m. Jack + B. m. Que & Exely Bhask Oceo reg.

Beergmment Co. D. Mudge Gr. S. Messelting

Bandy all men by these presents, that g Charles O. mudge of boyun, mortgages of a cortain mortgage guen by Engene Wood of said gayun to said Charles B. Mudge -tinter of the same stand between but a 881. A. D. & S. S. S. Label Deeds, lebro 1251 folio 17, in consideration of one dollar and other valuable considerations hard by Grances S. Hoesseltine of Boston the reserve whereas is hereby almouledged, do hereby assay, transfer, and all over unto the said Hoarelline the said mortgage deed the real estable thereby conveyed, and the note and claim thereby secured. I o have ouch to hold the same to the said bronear now right at, engress but are and low entlessoft. I air werett anoitionos ett at, acelenterenen seeplus; severef Joanel bud contained and to redemphon according to law. In Northeas whereof I here to set my hand and seal than 30th day of guery P881. Q.D Chas. B. Mudge emeary in believe bus beingil Mesulsosso W Jo Itlasun amma 3 I Suffalk is Boston 30 July 1889 of g. Olbert Brackers Then personally appeared the above named Coharles G. Mudge and allemousedged the foregoing instrument to be his free act and deed, before me, y. albert Brackert, guettee of the Geace. Bhassocoo Barers 6. Bec. July 30, 1889, 15m. hart 2 B.M. Back Exley Reff.

g. Q. audreus to GHALG

Sonow all men by these presents, that whereas 8. B. andrews J. John G. Widness of Salem in the la ounty of Easex and laon go anourway ent rabue estauxt, asteandearably to sklermom the look will and testament of my late fother John Ho Undrew of bolem, appresaid deceased, ded with my co-trustee the late George hudreurs of raid balen, deceased, co-trustee under said will

one thousand eight hundred and eighty nine. sonerery in belose and benjaid W. Sage Hount lose Lismos art you Boul of remark, & L of Bidney G. Breed o than your exceler fulered been evodo ent in beman noiter that be a securery believed evolo all at bus in justices an I When, In Whereas whereaf I hereto act my hand and seal this twenty-third day of guly in the year one thousand eight hundred and eighty-nine. games bs. Baul Commonwealth of Massochusetto. Essex 88. July 24 # 1889. Then Wesnings. at hurt spar. a baman swods and bewaryja jullanaared boul and achimentedged the foregoing anotherment to be their free betand deed, before me, U. E. Blood, guelice of the Geace Barexee Bach guly 31,1899, 45 m. Jack + B. m. Que & Exely Bhask Oceo reg.

Beergmment Co. D. Mudge Gr. S. Messelting

Bandy all men by these presents, that g Charles O. mudge of boyun, mortgages of a cortain mortgage guen by Engene Wood of said gayun to said Charles B. Mudge -tinter of the same stand between but a 881. A. D. & S. S. S. Label Deeds, lebro 1251 folio 17, in consideration of one dollar and other valuable considerations hard by Grances S. Hoesseltine of Boston the reserve whereas is hereby almouledged, do hereby assay, transfer, and all over unto the said Hoarelline the said mortgage deed the real estable thereby conveyed, and the note and claim thereby secured. I o have ouch to hold the same to the said bronear now right at, engress but are and low entlessoft. I air werett anoitionos ett at, acelenterenen seeplus; severef Joanel bud contained and to redemphon according to law. In Northeas whereof I here to set my hand and seal than 30th day of guery P881. Q.D Chas. B. Mudge emeary in believe bus beingil Mesulsosso W Jo Itlasun amma 3 I Suffalk is Boston 30 July 1889 of g. Olbert Brackers Then personally appeared the above named Coharles G. Mudge and allemousedged the foregoing instrument to be his free act and deed, before me, y. albert Brackert, guettee of the Geace. Bhassocoo Barers 6. Bec. July 30, 1889, 15m. hart 2 B.M. Back Exley Reff.

g. Q. audreus to GHALG

Sonow all men by these presents, that whereas 8. B. andrews J. John G. Widness of Salem in the la ounty of Easex and laon go anourway ent rabue estauxt, asteandearably to sklermom the look will and testament of my late fother John Ho Undrew of bolem, appresaid deceased, ded with my co-trustee the late George hudreurs of raid balen, deceased, co-trustee under said will

one thousand eight hundred and eighty nine. surrey in belose and benjail W. Sage Hount of bedrey G. Breed I I games B. Doul for the consid super your exceler julered beet evodo ent in beman noitard stran biso at resumery believed evodo all at bus in justices we built your see stever l'osererles saentres not my hand au seal this twenty-third day of July in the year one thousand eight hundred and eighty-nine. games os, Baul Commonwealth of Massaelmoets. Essex 88. July 24 🛱 1889. Then Wesney at most spal. a baman swods with bevoriful fulloward boul and actimuledged the foregoing unstrument to be their free betand deed, before me, a. C. Co. Bolood, gualice of the Geace Bareyee Been guly 31,1889, 45 m part + B.m. Que & Exely Bassoco reg.

Beergmuent C. P. Mudge Gr. S. Messeling

Bants, otherwy east by men les mande Charles O. mudge of boyum, mortgagee of a cortain mortgage guen by Engene Wood of said gayun to said Charles B. Mudge paled guly 22, a. G. 1882, and recorded until Casex Sout District Deeds, lebro 1251 folio 17, in consideration of one dollar and other valuable considerations hard by Grances S. Hoesseltine of Boston the rependent, uperare julished ab bedselvoules gulered or Joseph wheeler and all over unto the said Hoseselline the said morigage deed the real estable thereby conveyed, and the note and claim thereby secured. To howe and to hold the same to the said Ind eau nur riedt at , angesaa buic arun! aid buo entlessal. E air predt enditions get at, aceledbreuen teaplus; reuerof Joanel bud contained and to redemphon according to law. IN Northeas plury to pat the sal las bus busy you the set were of green when Q.D. 1889. Chas. G. Mudge Signed and sealed in presence. blesenlessas W go it los un omno 3 I buffelle so. Boston 30 July 1889. of g. albert Braeleest Then personally appeared the above named Coharles G. Mudge Jud allowedged the foregoing untrument to be his free act and deed, before Ms, y. albert: Brackert, gusture of the Brace. Bhassocpoo Barers 5. Rec. July 30,1889, 15m. part 20 mbbac 4 Exley Reff.

g. D. audreus to Gusta

Komow all menly these presents, what wherefor S. B. andrews J. John G. andrews of Salem in the Country of Earex and Com Monucolde of Massachusetts, itsestee under the provisions of the look will and testament of my late fother John Ho Undrew of bolem, afgresaid deceased, ded with my co-trustee the late George findreus of raid balen, deceased, co trustee under said will

rand Daniel 6. Smith hereby release unito the grantee and his here and assigns, all right of on to both doings aind promestead in the granted premues. In witness whereof we the said Daniel b. Smoth and Mary a. K. Smoth his wife thereunto set our hands and reals this record day of befrember in the year one thousand eight hundred and muety-one.

Frank V. Wright \ bommonwealth of Massachusetts & sex ss. September 2, 1891. Then personally appeared the above named Danue b. Smith and acknowledged the foregoing moti ment to be ens free act and deed, before me,

Frank V. Wright, quotice of the Peace.

Ever is Recid Oct. 31, 1891, 45 m. frat 10 a.M. Reciency Charlogod . Rep.

Throw all men by these presents that I samuel P. andrews H. P. andrews of Salem, in the bounty of Essex in the bommonwealth of Mas to ? and and backmells, Executor of the last will of John P. andrews late of Salem in the bounty of Exex and bommonwealth aforesaid, de ceased, which well was duly proved and allowed by the Probate bourt for said bounty on the first day of December a. D. 1890, do by virtue and in execution of the power to me given mark by said well and of every other power and authority me here to enabling, and in consideration of the sum of Fifty leven Houndred and Twenty Five dollars to me paid by William P. andrews of said salem, the receipt whereof is hereby acknowled ledged, hereby grant, bargain, sell and convey unto the south William P. andrews his heurs and assigns the following def ecribed Real Estate to wit: a certain parcel of land with the dwelling house thereon actuated on Eures Street in haid ballying bounded as follows: bournevering at the north-earterly conf ner thereof on Essex threet at land of Reabody, formerly of Topq, thence by said Earex Street one hundred one and to feet to land of northey; theree southerly by land of northey one hung dred hixteen and is feet to land of Havrengton, now or late; thence easterly by land of Harungton, now or later twenty en feet to land of Tutile, late of Bruce, thence northerly fifty feet by last named land to the north westerly corner there of; hence by the said last named land of Inthe seventy feet to land of Reabody; thence north westerly by said land of Reabody eighty three feet, mue muches to point begun of be all of said measurements more or less. To have and

rand Daniel 6. Smith hereby release unito the grantee and his here and assigns, all right of on to both doings aind promestead in the granted premues. In witness whereof we the said Daniel b. Smoth and Mary a. K. Smoth his wife thereunto set our hands and reals this record day of befrember in the year one thousand eight hundred and muety-one.

Frank V. Wright \ bommonwealth of Massachusetts & sex ss. September 2, 1891. Then personally appeared the above named Danue b. Smith and acknowledged the foregoing moti ment to be ens free act and deed, before me,

Frank V. Wright, quotice of the Peace.

Ever is Recid Oct. 31, 1891, 45 m. frat 10 a.M. Reciency Charlogod . Rep.

Throw all men by these presents that I samuel P. andrews H. P. andrews of Salem, in the bounty of Essex in the bommonwealth of Mas to ? and and backmells, Executor of the last will of John P. andrews late of Salem in the bounty of Exex and bommonwealth aforesaid, de ceased, which well was duly proved and allowed by the Probate bourt for said bounty on the first day of December a. D. 1890, do by virtue and in execution of the power to me given mark by said well and of every other power and authority me here to enabling, and in consideration of the sum of Fifty leven Houndred and Twenty Five dollars to me paid by William P. andrews of said salem, the receipt whereof is hereby acknowled ledged, hereby grant, bargain, sell and convey unto the south William P. andrews his heurs and assigns the following def ecribed Real Estate to wit: a certain parcel of land with the dwelling house thereon actuated on Eures Street in haid ballying bounded as follows: bournevering at the north-earterly conf ner thereof on Essex threet at land of Reabody, formerly of Topq, thence by said Earex Street one hundred one and to feet to land of northey; theree southerly by land of northey one hung dred hixteen and is feet to land of Havrengton, now or late; thence easterly by land of Harungton, now or later twenty en feet to land of Tutile, late of Bruce, thence northerly fifty feet by last named land to the north westerly corner there of; hence by the said last named land of Inthe seventy feet to land of Reabody; thence north westerly by said land of Reabody eighty three feet, mue muches to point begun of be all of said measurements more or less. To have and

one thousand nine hundred and twenty. Nicholas Tuccolo (seal) her Signed and sealed in presence of) Mary X Tuccolo (seal) mark COMMONWEALTH OF MASSACHUSETTS Witness to signature of Nicolas) Tuccolo and mark of Mary Tuccolo .) Essex ss. Oct. 18, 1920 Then per-G. W. Munsey Jr.) sonally appeared the above named Nicolas Tuccolo and acknowledged the foregoing instrument to be his free act and deed, before me, G. W. Munsey Jr. Justice of the Peace. Essex ss. Received Oct. 18, 1920, 30 m. past 3 P.M.Recorded and Examined.

Andrews

to

Perkins

One \$5.% One \$2. R.Stamps Documentary Canceled

KNOW ALL MEN BY THESE PRESENTS That I, Edith H. Andrews, of Salem, Essex County, Massachusetts, widow, for consideration paid, grant to Ethel B. M. Perkins, wife of Frank S. Perkins, of said Salem, with quitclaim covenants, a certain parcel of land with the buildings thereon situated on Essex Street in said SALEM, and bounded as follows: Commencing at the Northeasterly corner thereof on Essex Street at land now or formerly of Peabody; thence by said Essex Street one hundred one and 2/10 (101 and 2/10) feet to land now or formerly of Northey; thence Southerly by said land one hundred six teen and 9/10 (116 and 9/10) feet to land now or formerly of Harrington; thence Easterly by said land twenty six (26) feet to land now or formerly of Tuttle; thence Northerly by said land fifty (50) feet to the Northwest+ erly corner thereof; thence by said last mentioned land seventy (70) feet to land now or formerly of Peabody; and thence Northwesterly by said land eighty three feet, nine inches (83'9") to the point of beginning; be any or all of said measurements more or less, and however otherwise said premises may be bounded or described. Being the same premises conveyed to William P. Andrews by Samuel P. Andrews, executor, by deed dated July 28, 1891 and recorded with Essex South District Deeds, book 1325, page 285. Said premises are hereby conveyed subject to the taxes for 1920, the payment of which the Grantee assumes. For my title see the will of said William P. Andrews, probated in Essex County. WITNESS my hand and seal this 15 (seal)! Edith H. Andrews day of October 1920. COMMONWEALTH OF MASSACHUSETTS Berkshire ss. October 15 1920 Then personally appeared the above named Edith H. Andrews and acknowledged the foregoing instrument to be her free act and deed, before me Harvey P. Cole Notary Public (Notarial seal)

Harvey P. Cole Notary Public (Notarial seal)

My Commission expires 19 Term Expires Jan. 30, 1925.

Essex ss. Received Oct. 19, 1920, 20 m. past 10 A.M.Recorded and Examined.

Perkins et ux

to

Salem Co-op.Bk.

We, Frank S. Perkins and Ethel B. M. Perkins, my wife, in her own right, of Salem, Essex County, Massachusetts, for consideration paid, grant to

that he has filed in the Clerk's Office of the County of New York a certified copy of his appointment and qualification as Notary Public for the County of Queens with his autograph signature; that as such Notary Public, he was duly authorized by the laws of the State of New York to protest notes; to take and certify depositions, to administer oaths and affirmations; to take affidavits and certify the acknowledgment and proof of deeds and other written instruments for lands, tenements and hereditaments, to be read in evidence or recorded in this state; and further, that I am well acquainted with the handwriting of such Notary Public and verily believe that his signature to such proof or acknowledgment is genuine. IN TESTIMONY WHEREOF, I have hereunto set my hand and affixed the seal of said Court at the City of New York, in the County of New York, this 2 day of Oct. 1923

James A. Donegan Clerk (Court seal)

Essex ss. Received Oct. 4, 1923. 50 m. past 11 A.M. Recorded and Examined.

Discharge
Salem Co-op Bk.
On Back M. Deed
Rec. B. 2466
P. 544

The Salem Co-operative Bank, the mortgagee within named hereby acknowledges satisfaction of this mortgage. IN WITNESS WHEREOF the said Salem Co-operative Bank has caused its corporate seal to be hereto affixed and these presents to be signed, acknowledged, and delivered in its name and behalf by Albert C. Mackintire its Treasurer, this fourth day of October A.D.1923 COMMONWEALTH OF MASSACHUSETTS) Salem Co-operative Bank (Corporate seal) Essex, ss. Salem, Oct.4 1923.) by Albert C. Mackintire Treasurer Then personally appeared the above named Albert C. Mackintire, and acknowledged the foregoing instrument to be the free act and deed of the Salem Co-operative Bank, before me J. Clifford Entwisle Justice of the Peace

Essex ss. Received Oct. 4 1923. 6 m. past 12 P.M. Recorded and Examined.

Approved J. Clifford Entwisle Director

Plant et ux

to

Fay

One \$5. One \$2. & One \$1. R.Stamps Documentary Canceled. KNOW ALL MEN BY THESE PRESENTS That I, Ethel B. M. Plant formerly Perkins of Providence R.I. formerly of Salem, Essex County, Massachusetts for consideration paid, grant to William J. Fay of Salem with warranty covenants the land in said SALEM with the buildings thereon bounded and described as follows: Beginning at the northeasterly corner thereof on Essex Street at land now or formerly of Peabody, thence by said Essex Street 101.2 feet to land now or formerly of Northey, thence southerly by said land of Northey 116.9 feet to land now or formerly of Harrington, thence easterly by said land of Harrington 26 feet to land now or formerly of Tuttle, thence northerly 50 feet to the northwesterly corner thereof, thence by said last mentioned land 70 feet to land now or formerly of Peabody, and thence northwesterly by said land 83 feet 9 inches to the point of beginning. Being the same

that he has filed in the Clerk's Office of the County of New York a certified copy of his appointment and qualification as Notary Public for the County of Queens with his autograph signature; that as such Notary Public, he was duly authorized by the laws of the State of New York to protest notes; to take and certify depositions, to administer oaths and affirmations; to take affidavits and certify the acknowledgment and proof of deeds and other written instruments for lands, tenements and hereditaments, to be read in evidence or recorded in this state; and further, that I am well acquainted with the handwriting of such Notary Public and verily believe that his signature to such proof or acknowledgment is genuine. IN TESTIMONY WHEREOF, I have hereunto set my hand and affixed the seal of said Court at the City of New York, in the County of New York, this 2 day of Oct. 1923

James A. Donegan Clerk (Court seal)
Essex ss. Received Oct. 4, 1923. 50 m. past 11 A.M. Recorded and Examined.

Discharge
Salem Co-op Bk.
On Back M. Deed
Rec. B. 2466
P. 544

The Salem Co-operative Bank, the mortgagee within named hereby acknowledges satisfaction of this mortgage. IN WITNESS WHEREOF the said Salem Co-operative Bank has caused its corporate seal to be hereto affixed and these presents to be signed, acknowledged, and delivered in its name and behalf by Albert C. Mackintire its Treasurer, this fourth day of October A.D.1923 COMMONWEALTH OF MASSACHUSETTS) Salem Co-operative Bank (Corporate seal) Essex, ss. Salem, Oct.4 1923.) by Albert C. Mackintire Treasurer Then personally appeared the above named Albert C. Mackintire, and acknowledged the foregoing instrument to be the free act and deed of the Salem Co-operative Bank, before me J. Clifford Entwisle Justice of the Peace

Essex ss. Received Oct. 4 1923. 6 m. past 12 P.M. Recorded and Examined.

Approved J. Clifford Entwisle Director

Plant et ux to

Fay

One \$5. One \$2. & One \$1. R.Stamps Documentary Canceled.

KNOW ALL MEN BY THESE PRESENTS That I, Ethel B. M. Plant formerly Perkins of Providence R.I. formerly of Salem, Essex County, Massachusetts for consideration paid, grant to William J. Fay of Salem with warranty covenants the land in said SALEM with the buildings thereon bounded and described as follows: Beginning at the northeasterly corner thereof on Essex Street at land now or formerly of Peabody, thence by said Essex Street 101.2 feet to land now or formerly of Northey, thence southerly by said land of Northey 116.9 feet to land now or formerly of Harrington, thence easterly by said land of Harrington 26 feet to land now or formerly of Tuttle, thence northerly 50 feet to the northwesterly corner thereof, thence by said last mentioned land 70 feet to land now or formerly of Peabody, and thence northwesterly by said land 83 feet 9 inches to the point of beginning. Being the same

consideration in this deed does not exceed one hundred (\$100) dollars. WITNESS my hand and seal this 21st day of April 1944. Catherine L. Begley
THE COMMONWEALTH OF MASSACHUSETTS Essex ss. April 21 1944 Then personally
appeared the above named Catherine L. Begley and acknowledged the foregoing
instrument to be her free act and deed, before me
Charles A. Green Notary Public My commission expires Jan. 21, 1949.
Essex ss. Received Apr. 24, 1944. 44 m. past 12 P.M. Recorded and Examined.

KNOW ALL MEN BY THESE PRESENTS that I, Ardelia W. Batchelder, assignee and present holder of mortgage given by Lizzie W. Ames and Charles W. Ames, her husband, in her right, to Samuel A. Guilford dated Aug. 25, 1890 and recorded with Essex So. Dist. Deeds, B. 1228, P. 222, and assigned to me by assignment recorded in said Registry, B. 1599, P. 72, in consideration of Fourteen hundred and fifty Dollars to me paid by Charles W. Ames, do hereby cancel and discharge said mortgage and release and quitclaim unto the said Charles W. Ames, and his heirs and assigns forever, all interest acquired under said mortgage in the premises therein described. IN WITNESS WHEREOF I, the Ardelia W. Batchelder, hereunto set my hand and affix my seal this fifteenth day of November, A.D., 1918. Ardelia W. Batchelder (seal)

COMMONWEALTH OF MASSACHUSETTS Essex ss. Lynn, Nov. 15, 1918. Then personally appeared the above named Ardelia W. Batchelder and acknowledged the foregoing instrument to be her free act and deed, before me,

Frederick W. Ryan Notary Public
Essex ss. Received Apr. 26, 1944. 19 m. past 4 P.M. Recorded and Examined

I, William A. Fay of Salem, Essex County, Massachusetts, for consideration paid, grant to Agnes G. Bouchard and Adelard Bouchard, husband and wife, as joint tenants and not as tenants in common, both of Peabody, Essex County, Massachusetts, with WARRANTY COVENANTS all my right, title and interest in and to the land in said SALEM with the buildings thereon, bounded and described as follows: Beginning at the Northeasterly corner thereof on Essex Street at land now or formerly of Peabody; thence by said Essex Street 101.2 feet to land now or formerly of Northey; thence Southerly by said land of Northey 116.9 feet to land now or formerly of Harrington; thence Easterly by said land of Harrington 26 feet to land now or formerly of Tuttle; thence Northerly 50 feet to the Northwesterly corner thereof; thence by said last mentioned land seventy (70) feet to land now or formerly of Peabody, and thence Northwesterly by said land eighty-three (83'9") feet nine inches to the point of beginning. Being the same premises conveyed to William J. Fay by deed of Ethel B. M. Plant, dated October 4, 1923

Discharge
Batchelder
to
Ames

Recorded anew

to

Bouchard
et ux

One \$1. &
One .10
R. Stamps
Documentary
Canceled

consideration in this deed does not exceed one hundred (\$100) dollars. WITNESS my hand and seal this 21st day of April 1944. Catherine L. Begley
THE COMMONWEALTH OF MASSACHUSETTS Essex ss. April 21 1944 Then personally
appeared the above named Catherine L. Begley and acknowledged the foregoing
instrument to be her free act and deed, before me
Charles A. Green Notary Public My commission expires Jan. 21, 1949.
Essex ss. Received Apr. 24, 1944. 44 m. past 12 P.M. Recorded and Examined.

KNOW ALL MEN BY THESE PRESENTS that I, Ardelia W. Batchelder, assignee and present holder of mortgage given by Lizzie W. Ames and Charles W. Ames, her husband, in her right, to Samuel A. Guilford dated Aug. 25, 1890 and recorded with Essex So. Dist. Deeds, B. 1228, P. 222, and assigned to me by assignment recorded in said Registry, B. 1599, P. 72, in consideration of Fourteen hundred and fifty Dollars to me paid by Charles W. Ames, do hereby cancel and discharge said mortgage and release and quitclaim unto the said Charles W. Ames, and his heirs and assigns forever, all interest acquired under said mortgage in the premises therein described. IN WITNESS WHEREOF I, the Ardelia W. Batchelder, hereunto set my hand and affix my seal this fifteenth day of November, A.D., 1918. Ardelia W. Batchelder (seal)

COMMONWEALTH OF MASSACHUSETTS Essex ss. Lynn, Nov. 15, 1918. Then personally appeared the above named Ardelia W. Batchelder and acknowledged the foregoing instrument to be her free act and deed, before me,

Frederick W. Ryan Notary Public
Essex ss. Received Apr. 26, 1944. 19 m. past 4 P.M. Recorded and Examined

I, William A. Fay of Salem, Essex County, Massachusetts, for consideration paid, grant to Agnes G. Bouchard and Adelard Bouchard, husband and wife, as joint tenants and not as tenants in common, both of Peabody, Essex County, Massachusetts, with WARRANTY COVENANTS all my right, title and interest in and to the land in said SALEM with the buildings thereon, bounded and described as follows: Beginning at the Northeasterly corner thereof on Essex Street at land now or formerly of Peabody; thence by said Essex Street 101.2 feet to land now or formerly of Northey; thence Southerly by said land of Northey 116.9 feet to land now or formerly of Harrington; thence Easterly by said land of Harrington 26 feet to land now or formerly of Tuttle; thence Northerly 50 feet to the Northwesterly corner thereof; thence by said last mentioned land seventy (70) feet to land now or formerly of Peabody, and thence Northwesterly by said land eighty-three (83'9") feet nine inches to the point of beginning. Being the same premises conveyed to William J. Fay by deed of Ethel B. M. Plant, dated October 4, 1923

Discharge
Batchelder
to
Ames

Recorded anew B3368 P. 560

to

Bouchard
et ux

One \$1. &
One .10
R. Stamps
Documentary
Canceled

I, Adelard Bouchard	
of Penbody,	Essex County, Massachusetts, ation paid, grant to L. Alexander Vance of Lincoln,
Middlesex County, Ma	sachusetts,
·	with quitclate covenants
all my right, title	and interest in and to the land in said Salem ildings thereon, bounded and described as follows:
(1)	(Description and cocumbrances; if any)
	theasterly corner thereof on Essex Street at land
thence by said	Essex Street one hundred one and 2/10 (101.2)
thence Souther]	y by said land of Northey one number sixteen
Farringt	thy said land of Harrington twenty-six (25)
	and now or formerly of Tuttle; y fifty (50) feet to the Northwesterly corner
the area of a	last mentioned land seventy (70) feet to land
	chamenly of Peshody: 800
(9) incl	sterly by soid land eighty-three (83) feet nine, ies to the point of beginning.
حالل ما المستعدد والمستعدد	of william A. Fay to Arnes G. Bouchard and ared April 22, 1944 and recorded with Essex
Adelard Bouchard, de South District Regi	stry of Deeds, Book 3365, page 359. See also ichard et als to L. Alexander Vance dated
January 29, 1957 an	ithard et als to L. Alexander vance dated in recorded with said Registry of Deeds, of January 29, 1957.
Regist as Document #3	of January 29, 1957.
This conveyance is	made for nominal consideration.
I, Agnes G. Bouchar	husband of said grantor, wife of said grantor,
release to said grantee all rig	thts of dower and homestead and other interests therein.
Mitheese Our hand	and seals this 29th day of January 1957.
	4210/221 /21 Wala 2421
***************************************	Com Il Banchara

	The Commonwealth of Massachusetts
Essex,s	January 29, 1957.
Then personally appeare	d the above named Adelard Bouchard
and acknowledged the foreg	roing instrument to be his free act and deed, before me
	James F. 1 och
	James F. Tobin, Notary Public - Institution of 1941
1	My commission expires March 18, 1961
Essex as. Recorde	d Feb. 12, 1957. At 8 o'dlock A. M. 49

I, L. ALEXANDER VANCE,

of Lincoln Middlesex County, Massachusetts, being Ammarried, for consideration paid, grant to RAYMOND A. DILLON of Winchester, Massachusetts, EDWARD P. WELLS of West Newbury, Massachusetts and LOUIS D. SAVAGE of Lynnfield, Massachusetts,

with quitclaim covenants

the land in with the buildings thereon, situated on Essex Street in Salem, Essex County, said ***(**DESCONSCENTIAL COMMONWEALTH, bounded and described as follows:

Beginning at the Northeasterly corner thereof on Essex Street at land now or formerly of Peabody;

thence by said Essex Street one hundred one and 2/10 (101.2) feet to land now or formerly of Northey;

thence Southerly by said land of Northey one hundred sixteen and 9/10 (116.9) feet to land now or formerly of Harrington;

thence Easterly by said land of Harrington twenty-six (26) feet to land now or formerly of Tuttle;

thence Northerly fifty (50) feet to the Northwesterly corner thereof;

thence by said last mentioned land seventy (70) feet to land now or formerly of Peabody; and

thence Northwesterly by said land eighty-three (33) feet nine (9) inches to the point of beginning.

For title of the grantor, see deed of Agnes G. Bouchard et als dated January 29, 1957 recorded with Essex Deeds, Book 4343, Page 159 and deed of Adelard Bouchard dated January 29, 1957, recorded with said Deeds, Book 4346, Page 245.

This conveyance is subject to a first mortgage held by Harvard Trust Company dated December 26, 1957, recorded with said Deeds, Book 4431, Page 314, in the criginal principal amount of \$25,000., which the grantees, by the acceptance of this deed, jointly and severally assume and agree to pay in full.

I, JANE K. VANCE,

Amshandx wife of said grantor,

release to said grantee all rights of dower and homestead and other interests therein.

Mass. Excise Stamps \$ 58.95 afrixed and cancelled on back of this strument

1972 day of June 19.50.

L. Alexander Vance

June K. Vance

The Commonwealth of Massachusetts

Suffolk ss

June 29 19 59

Then personally appeared the above named

L. Alexander Vance

and acknowledged the foregoing instrument to be his

U. S. Docum. Stamps \$ 38.50 affixed and cancelled on back of this instrument

free act and deed, before me

Notary Public Justice Power

Notary Public Justice Power

My commission expires

ESSEX SS.RECORDED JULY 3,1959. 10 M.PAST 8 A.M. #15

(* Individual - Joint Tenants - Tenants in Common - Tenants by the Entirety.)

2 5 4

We, Louis D. Savage, of Lynnfield, Essex County, Massachusetts, Raymond A. Dillon, of Winchester, Middlesex County, Massachusetts, and Edward P. Wells, of West Newbury, in said Essex County,

nê

Company xivines no properties.

being xmanuscrized, for consideration paid, grant to Frederick P. Keach, of Swampscott, in said County of Essex,

o¢X.

with quitelaim covenants

the land ark with the buildings thereon, situated on Essex Street, in Salem, Essex County, Massachusetts, and bounded and described as follows:

Beginning at the Northeasterly corner thereof on Essex Street at land now or formerly of Peabody; thence by said Essex Street, one hundred one and 2/10 (101.2) feet to land now or formerly of Northey; thence Southerly by said land of Northey, one hundred sixteen and 9/10 (116.9) feet to land now or formerly of Harrington; thence Easterly by said land of Harrington, twenty-six (26) feet to land now or formerly of Tuttle; thence Northerly, fifty (50) feet to the Northwesterly corner thereof; thence by said last mentioned land, seventy (70) feet to land now or formerly of Peabody; and thence Northwesterly by said land, eighty-three (83) feet nine (9) inches to the point of beginning.

For title of the grantors, see deed from L. Alexander Vance to Raymond A. Dillon et als, dated June 29, 1959, recorded with Essex Deeds in Book 4576, Page 224.

Said premises are conveyed subject to taxes for the current year which have been apportioned and which the grantee assumes and agrees to pay.

We, Louis D. Savage, of Lynnfield, Essex County, Massachusetts, Raymond A. Dillon, of Winchester, Middlesex County, Massachusetts, and Edward P. Wells, of West Newbury, in said Essex County,

ЮŔ

Countys; xinfassaxobxaxottis;x

being xmanuscrized, for consideration paid, grant to Frederick P. Keach, of Swampscott, in said County of Essex,

ø£X.

with quitclaim covenants

the land ax with the buildings thereon, situated on Essex Street, in Salem, Essex County, Massachusetts, and bounded and described as follows:

Beginning at the Northeasterly corner thereof on Essex Street at land now or formerly of Peabody; thence by said Essex Street, one hundred one and 2/10 (101.2) feet to land now or formerly of Northey; thence Southerly by said land of Northey, one hundred sixteen and 9/10 (116.9) feet to land now or formerly of Harrington; thence Easterly by said land of Harrington, twenty-six (26) feet to land now or formerly of Tuttle; thence Northerly, fifty (50) feet to the Northwesterly corner thereof; thence by said last mentioned land, seventy (70) feet to land now or formerly of Peabody; and thence Northwesterly by said land, eighty-three (83) feet nine (9) inches to the point of beginning.

For title of the grantors, see deed from L. Alexander Vance to Raymond A. Dillon et als, dated June 29, 1959, recorded with Essex Deeds in Book 4576, Page 224.

Said premises are conveyed subject to taxes for the current year which have been apportioned and which the grantee assumes and agrees to pay.

I, Frederick P. Keach

of Swampscott, Essex

County, Massachusetts.

being unmarried, for consideration paid, and in full consideration of \$1.00

grant to Frederick P. Keach and Margaret A. Keach, husband and wife as tenants by the entirety
34 Stanwood Road, Swampscott, MA οf with quitclatus consumnts

the land is with the buildings thereon, situated on Essex Street, in Salem, Essex County, Massachusetts, and bounded and described as follows: (Description and encumbrance, if any)

Beginning at the Northeasterly corner thereof on Essex Street at land now or formerly of Peabody; thence by said Essex Street, one hundred one and 2/10 (101.2) feet to land now or formerly of Northey; thence Southerly by said land of Northey, one hundred sixteen and 9/10 (116.9) feet to land now or formerly of Harrington; thence Easterly by said land of Harrington, twenty-six (26) feet to land now or formerly of Tuttle; thence Northerly, fifty (50) feet to the Northwesterly corner thereof; thence by said last mentioned land, seventy (70) feet to land now or formerly of Peabody; and thence Northwesterly by said land, eighty-three (83) feet nine (9) inches to the point of beginning. to the point of beginning.

For title, see deed of Louis D. Savage, et al, dated May 26, 1961, and recorded at Book 4775, Page 254, Essex South Registry of Deeds.

This conveyance is made subject to all encumbrances of record.

Ü

Witness	MYhand	and seal	this o	6 XX	day of,	Qp.	Ll	,19.88	
***************************************		***************************************	····	FREDE	RICK P	P Sea KEAC	R.	***********	
***************************************	***************************************		••••				······	*******************	
	Œ	þe Commo	nwealth o	f B assar					
ESSEX	:	55.			li	pul	20	1988	
Then pers	onally appeared the	above name	ed FREE	ERICK				(EV 18 L	
and acknowled	ged the foregoing i	nstrument to	be hi	.s	free act a	nd deed b	efore me	روا التابي	رق
				17	Tem.	$\dot{\Omega}$	ف00،		ر ا
						Notary Pu	lik - Josef	g of the Peac	/ <u>`</u> `;
				My commissi	on expires	"/28	04	, ·· 199)	

(*Individual - Joint Tenants - Tenants in Common.)

CHAPTER 183 SEC. 6 AS AMENDED BY CHAPTER 497 OF 1969 CHAPTER 183 SEC. 6 AS AMENDED BY CHAPTER 497 OF 1969

mind for record shall consist no reservoired upon it the full name, residence and post office address of the grant
smooth of the full consideration thereof in dollars or the nature of the other consideration therefor, if not deliver
any tum. The full consideration thatil mean the total price for the conveyance without deduction (or say liens
and by the grantee or remaining thereon. All such endorments and recitals shall be recorded as part of the dee
with this section shall not affect the validity of any deed. No register of deeds shall accept a deed for recording unle
with the requirements of this section. ځل

Frederick P. Keach and Margaret A. Keach, husband and wife,

34 Stanwood Road, Swampscott,

Essex

County, Massachusetts

in consideration of \$240.000.00

BK 10876 PAGE 367

James J. Jervinis, Trustee of Tuition Realty Trust u/d/t dated grant to July 18, 1991, which is recorded herewith

of 393 Essex Street, Salem, Massachusetts

with quitclaim covenants

盗

the land MX with the buildings thereon, situated on Essex Street, in Salem, Essex County, Massachusetts, and bounded and described as follows:

Beginnning at the Northeasterly corner thereof on Essex Street at land now or formerly of Peabody; thence by said Essex Street, one hundred one and 2/10 (101.2) feet to land now or formerly of Northey; thence Southerly by said land of Northey, one hundred sixteen and 9/10 (116.9) feet to land now or formerly of Harrington; thence Easterly by said land of Harrington, twentysix (26) feet to land now or formerly of Tuttle; thence Northerly, fifty (50) feet to the Northwesterly corner thereof; thence by said last mentioned land, seventy (70) feet to land now or formerly of Peabody; and thence Northwesterly by said land, eightythree (83) feet nine (9) inches to the point of beginning.

For title, see deed of Frederick P. Keach, dated April 20, 1988 to the Grantors, and recorded At Book 9604, Page 399, Essex South Registry of Deeds.

FREDERICK P. KEACA	
margarel a Kearle	ر
MARGARET A. KEACH	
	_

The Commonwealth of Massachusetts

Essex

JULY 19.

Then personally appeared the above named Frederick P. Keach and Margaret A.

Keach

and acknowledged the foregoing instrument to be their

Notary Public

My commission expires HOV.



MASSACHUSETTS EXCISE TAX Southern Essex District ROD Date: 04/04/2017 11:08 AM

ID: 1176899 Doc# 20170404002110 Fee: \$3,534.00 Cons: \$775,000.00

QUITCLAIM DEED

I, JAMES J. JERVINIS, TRUSTEE OF TUITION REALTY TRUST, under Declaration of Trust dated July 18, 1991, and recorded on July 22, 1991, at Book 10876, Page 364, in the Essex South Registry of Deeds, of 3 Brook Circle, Danvers, Massachusetts, 01923, for consideration paid in the amount of Seven Hundred Seventy-Five Thousand and XX/100 (\$775,000.00) Dollars, grant to 393 ESSEX STREET REALTY, LLC, with a business address of 500 Chapman Street, Suite 201, Canton, Massachusetts, 02021,

with QUITCLAIM COVENANTS

The land with the buildings thereon, situated on Essex Street, in Salem, Essex County, Massachusetts, and bounded and described as follows:

Beginning at the Northeasterly corner thereof on Essex Street at land now or formerly of Peabody; thence by said Essex Street, one hundred one and 2/10 (101.2) feet to land now or formerly of Northey; thence Southerly by said land of Northey, one hundred sixteen and 9/10 (116.9) feet to land now or formerly of Harrington; thence Easterly by said land of Harrington, twenty-six (26) feet to land now or formerly of Tuttle; thence Northerly, fifty (50) feet to the Northwesterly corner thereof; thence by said last mentioned land, seventy (70) feet to land now or formerly of Peabody; and thence Northwesterly by said land, eighty- three (83) feet nine (9) inches to the point of beginning.

Being the same premises as described in the deed of Frederich P. Keach and Margaret A. Keach dated July 19, 1991, and recorded at **Book 10876**, **Page 367**, in the Essex South District Registry of Deeds.

Grantor hereby releases and waives any and all rights of homestead in the property and further states that no other person, beneficiary or entity is entitled to an Estate of Homestead in the Premises.



MASSACHUSETTS EXCISE TAX Southern Essex District ROD Date: 04/04/2017 11:08 AM

ID: 1176899 Doc# 20170404002110 Fee: \$3,534.00 Cons: \$775,000.00

QUITCLAIM DEED

I, JAMES J. JERVINIS, TRUSTEE OF TUITION REALTY TRUST, under Declaration of Trust dated July 18, 1991, and recorded on July 22, 1991, at Book 10876, Page 364, in the Essex South Registry of Deeds, of 3 Brook Circle, Danvers, Massachusetts, 01923, for consideration paid in the amount of Seven Hundred Seventy-Five Thousand and XX/100 (\$775,000.00) Dollars, grant to 393 ESSEX STREET REALTY, LLC, with a business address of 500 Chapman Street, Suite 201, Canton, Massachusetts, 02021,

with QUITCLAIM COVENANTS

The land with the buildings thereon, situated on Essex Street, in Salem, Essex County, Massachusetts, and bounded and described as follows:

Beginning at the Northeasterly corner thereof on Essex Street at land now or formerly of Peabody; thence by said Essex Street, one hundred one and 2/10 (101.2) feet to land now or formerly of Northey; thence Southerly by said land of Northey, one hundred sixteen and 9/10 (116.9) feet to land now or formerly of Harrington; thence Easterly by said land of Harrington, twenty-six (26) feet to land now or formerly of Tuttle; thence Northerly, fifty (50) feet to the Northwesterly corner thereof; thence by said last mentioned land, seventy (70) feet to land now or formerly of Peabody; and thence Northwesterly by said land, eighty- three (83) feet nine (9) inches to the point of beginning.

Being the same premises as described in the deed of Frederich P. Keach and Margaret A. Keach dated July 19, 1991, and recorded at **Book 10876**, **Page 367**, in the Essex South District Registry of Deeds.

Grantor hereby releases and waives any and all rights of homestead in the property and further states that no other person, beneficiary or entity is entitled to an Estate of Homestead in the Premises.



SO.ESSEX #588 Bk:40619 Pg:560 12/29/2021 03:56 PM DEED Pg 1/2 eRecorded

MASSACHUSETTS EXCISE TAX Southern Essex District ROD Date: 12/29/2021 03:56 PM

ID: 1504176 Doc# 20211229005880 Fee: \$4,674.00 Cons: \$1,025,000.00

QUITCLAIM DEED

393 ESSEX STREET REALTY, LLC, a Massachusetts limited liability company, with a mailing address of 500 Chapman Street, first floor, Canton, Massachusetts 02021 for consideration paid in the amount of ONE MILLION TWENTY-FIVE THOUSAND and 00/100 DOLLARS (\$1,025,000.00) grant to OLD FEZZIWIG LLC, a Massachusetts limited liability company with a principal office address of 395 Essex Street, Salem, Massachusetts

with Quitclaim Covenants,

The land with the buildings thereon, situated on Essex Street, in Salem, Essex County, Massachusetts, and bounded and described as follows:

Beginning at the Northeasterly corner thereof on Essex Street at land now or formerly of Peabody; thence by said Essex Street, one hundred one and 2/10 (101.2) feet to land now or formerly of Northey; thence Southerly by said land of Northey, one hundred sixteen and 9/10 (116.9) feet to land now or formerly of Harrington; thence Easterly by said land of Harrington, twenty-six (26) feet to land now or formerly of Tuttle; thence Northerly, fifty (50) feet to the Northwesterly corner thereof; thence by said last mentioned land, seventy (70) feet to land now or formerly of Peabody; and thence Northwesterly by said land, eighty-three (83) feet nine (9) inches to the point of beginning.

The Grantor certifies that it is not classified during its current taxable year as a corporation for federal income tax purposes.

Meaning and intending to convey the same premises conveyed by deed dated March 31, 2017 and recorded with the Essex South District Registry of Deeds in Book 35778, Page 201.

[Remainder of page intentionally left blank]



SO.ESSEX #588 Bk:40619 Pg:560 12/29/2021 03:56 PM DEED Pg 1/2 eRecorded

MASSACHUSETTS EXCISE TAX Southern Essex District ROD Date: 12/29/2021 03:56 PM

ID: 1504176 Doc# 20211229005880 Fee: \$4,674.00 Cons: \$1,025,000.00

QUITCLAIM DEED

393 ESSEX STREET REALTY, LLC, a Massachusetts limited liability company, with a mailing address of 500 Chapman Street, first floor, Canton, Massachusetts 02021 for consideration paid in the amount of ONE MILLION TWENTY-FIVE THOUSAND and 00/100 DOLLARS (\$1,025,000.00) grant to OLD FEZZIWIG LLC, a Massachusetts limited liability company with a principal office address of 395 Essex Street, Salem, Massachusetts

with Quitclaim Covenants,

The land with the buildings thereon, situated on Essex Street, in Salem, Essex County, Massachusetts, and bounded and described as follows:

Beginning at the Northeasterly corner thereof on Essex Street at land now or formerly of Peabody; thence by said Essex Street, one hundred one and 2/10 (101.2) feet to land now or formerly of Northey; thence Southerly by said land of Northey, one hundred sixteen and 9/10 (116.9) feet to land now or formerly of Harrington; thence Easterly by said land of Harrington, twenty-six (26) feet to land now or formerly of Tuttle; thence Northerly, fifty (50) feet to the Northwesterly corner thereof; thence by said last mentioned land, seventy (70) feet to land now or formerly of Peabody; and thence Northwesterly by said land, eighty-three (83) feet nine (9) inches to the point of beginning.

The Grantor certifies that it is not classified during its current taxable year as a corporation for federal income tax purposes.

Meaning and intending to convey the same premises conveyed by deed dated March 31, 2017 and recorded with the Essex South District Registry of Deeds in Book 35778, Page 201.

[Remainder of page intentionally left blank]